

Appendix C - Access Change from 81 Locations - Isochrone Maps

Location Reference Map

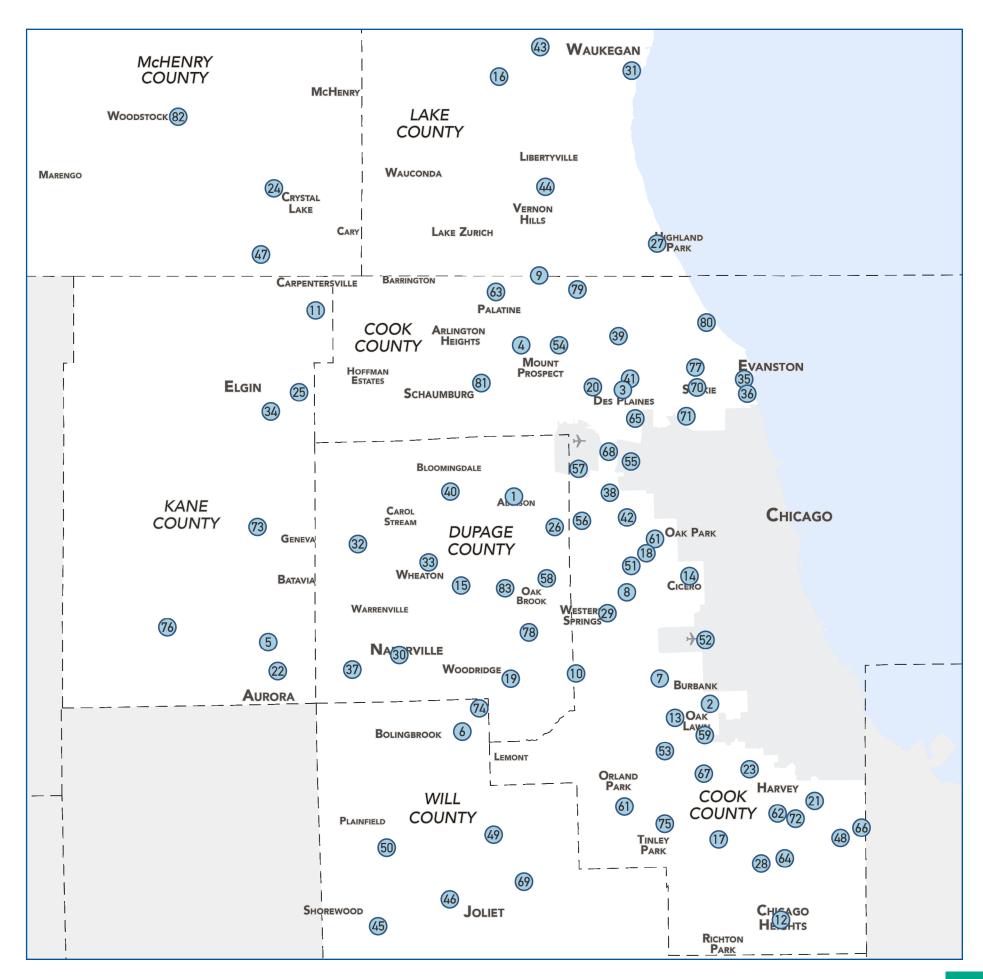
This appendix includes a set of maps that show how far people could go:

- in 60 minutes or less
- using transit and walking only
- in each of the three future network concepts
- compared to how far they can go with existing transit service
- starting from 83 prominent locations throughout Pace's service area.

Each location has a number that matches its name, in alphabetical order.

Transit service in these maps includes Pace, CTA and Metra service. The 60 minute travel time includes time spent:

- walking to and from the nearest stop, at the beginning and end of the trip.
- waiting, based on how often the bus or train comes by, and whether any transfers are required
- **riding**, based on average bus speeds in different areas and average speeds on each rail line.

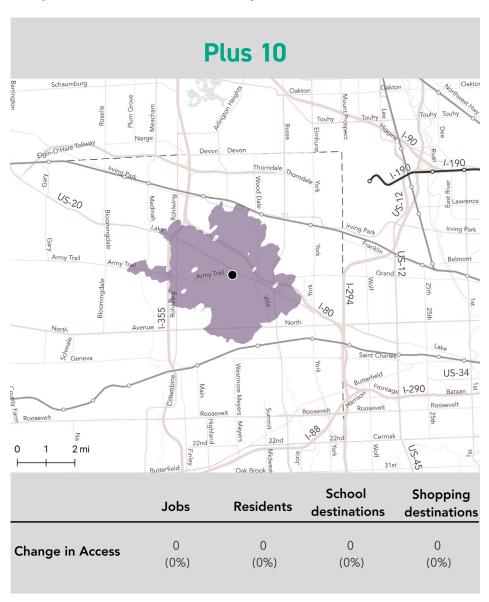


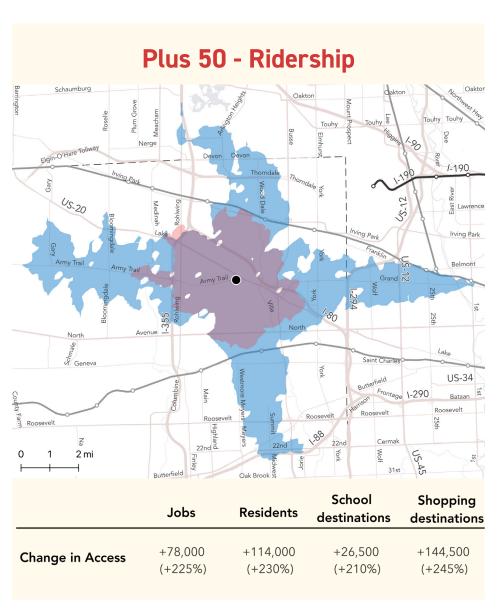
1 - Addison Village Hall & Public Library

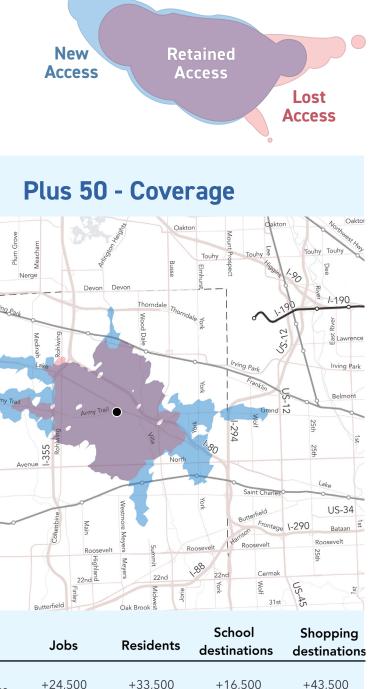
On a weekday in the daytime, how far could I go in 60 minutes by transit and walking, depending on the network concept, compared to where I can go now?

Starting location: DuPage County

Army Trail Rd & John F Kennedy Dr, Addison, IL







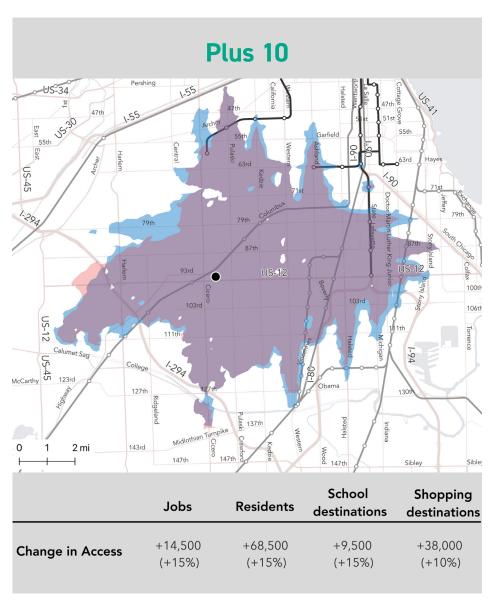
	Jobs	Residents	destinations	destination
Change in Access	+24,500 (+70%)	+33,500 (+65%)	+16,500 (+130%)	+43,500 (+75%)

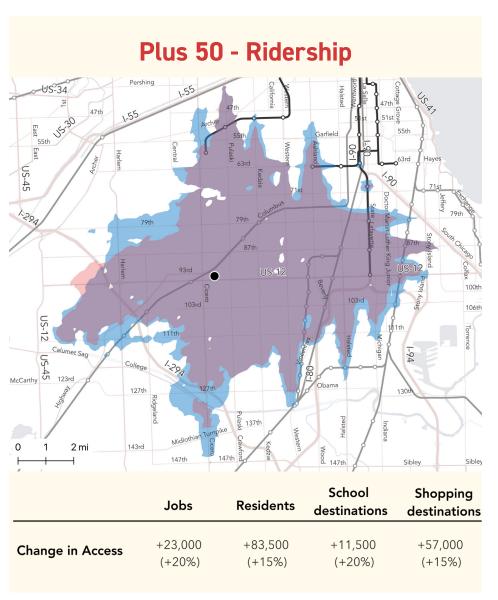
2 - Advocate Christ Medical Center

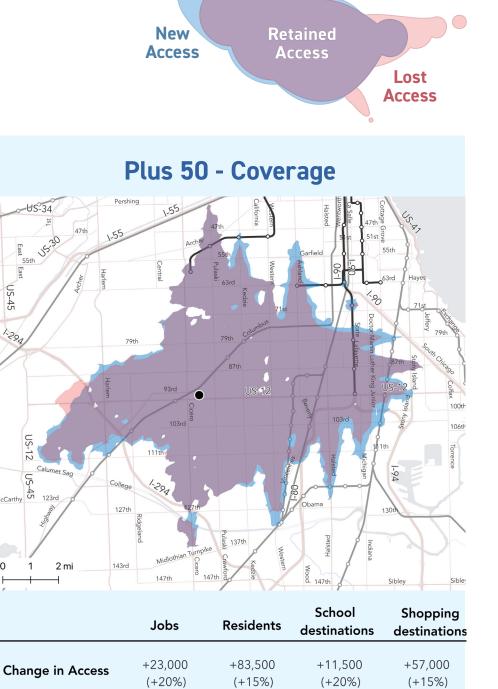
On a weekday in the daytime, how far could I go in 60 minutes by transit and walking, depending on the network concept, compared to where I can go now?

Starting location: Cook County

4440 W 95th St, Oak Lawn, IL





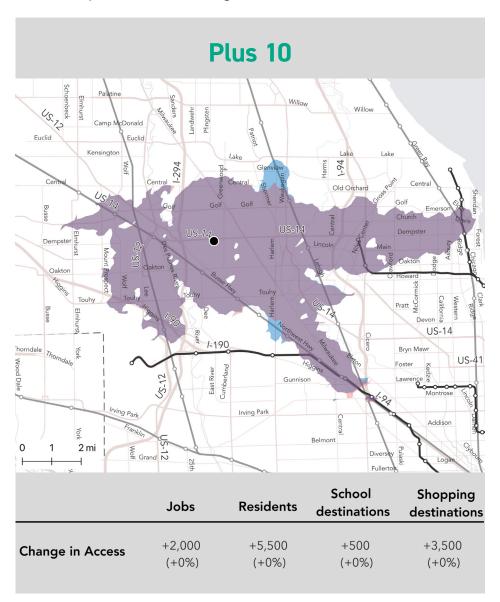


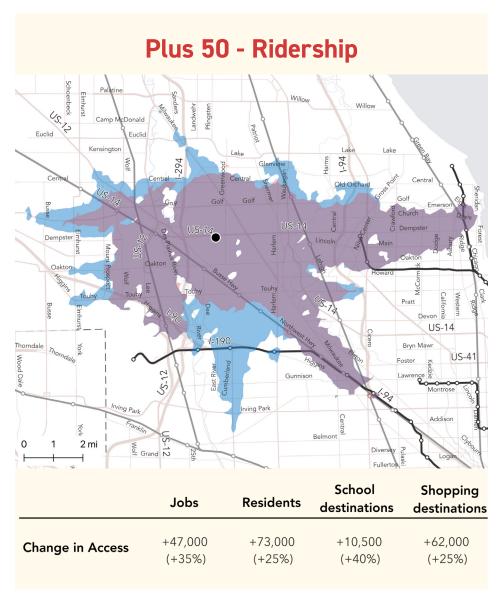
3 - Advocate Lutheran Hospital

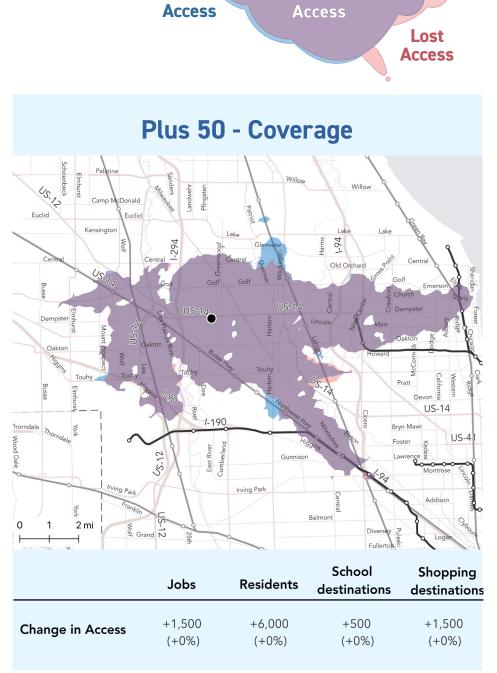
On a weekday in the daytime, how far could I go in 60 minutes by transit and walking, depending on the network concept, compared to where I can go now?

Starting location: Cook County

1775 Dempster St, Park Ridge, IL







New

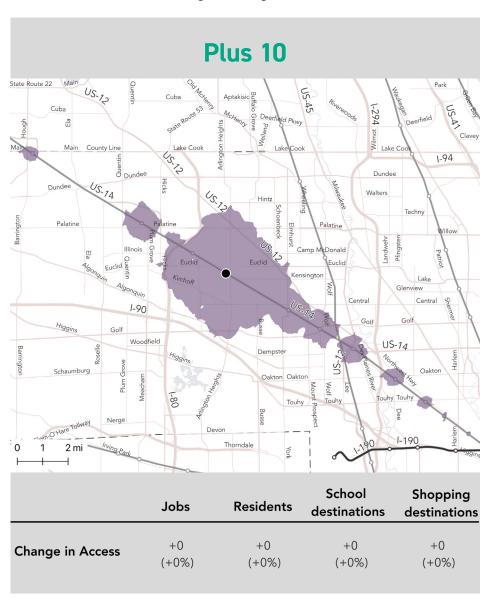
Retained

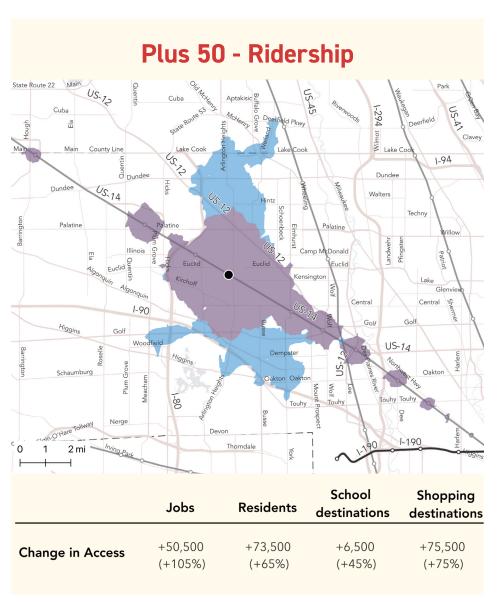
4 - Arlington Heights - Downtown

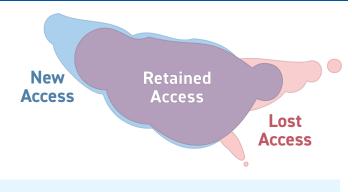
On a weekday in the daytime, how far could I go in 60 minutes by transit and walking, depending on the network concept, compared to where I can go now?

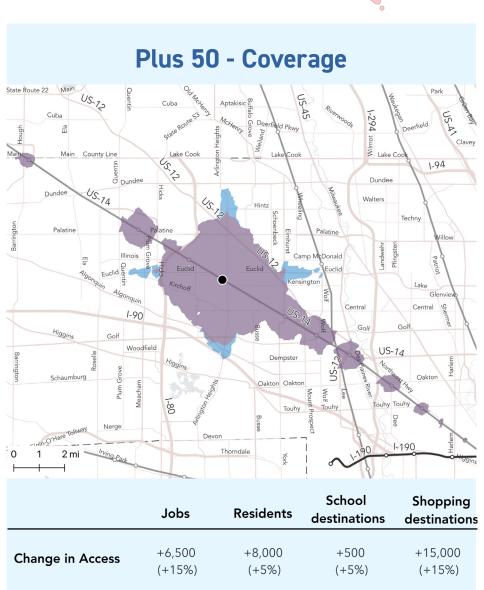
Starting location: Cook County

Vail Ave & Davis St, Arlington Heights, IL







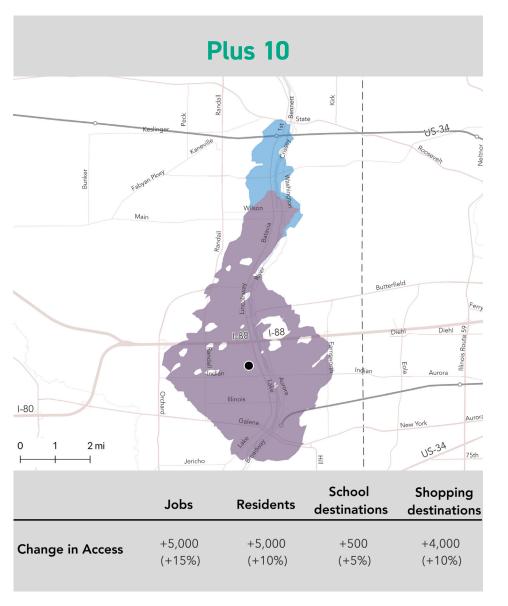


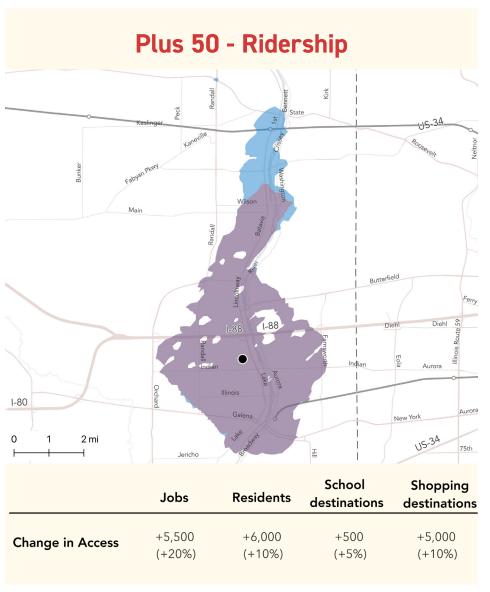
5 - Ascension Mercy Hospital

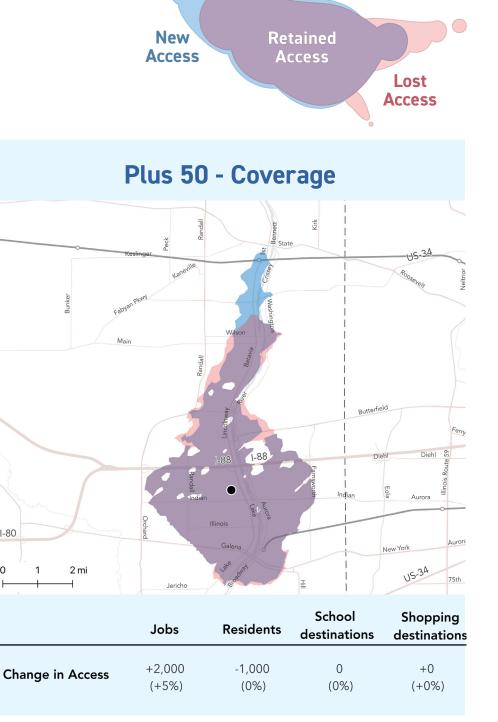
On a weekday in the daytime, how far could I go in 60 minutes by transit and walking, depending on the network concept, compared to where I can go now?

Starting location: Kane County

1325 N Highland Ave, Aurora, IL





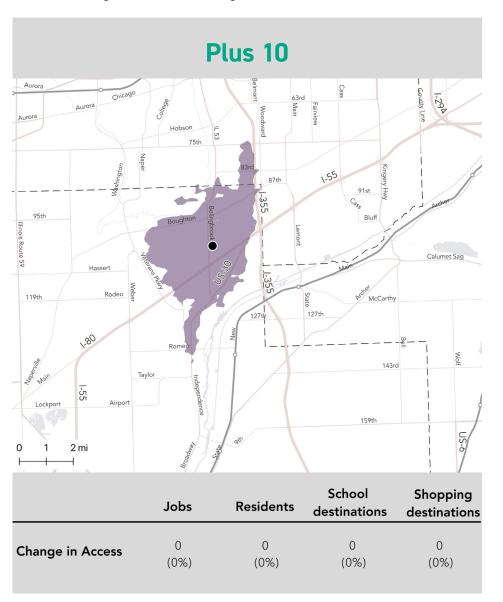


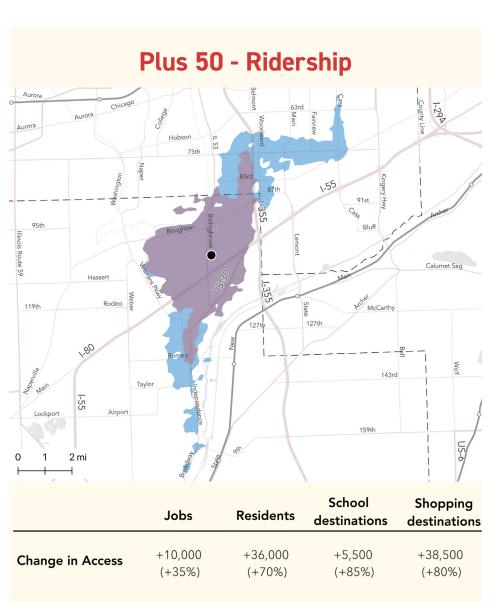
6 - Bollingbrook - Walmart

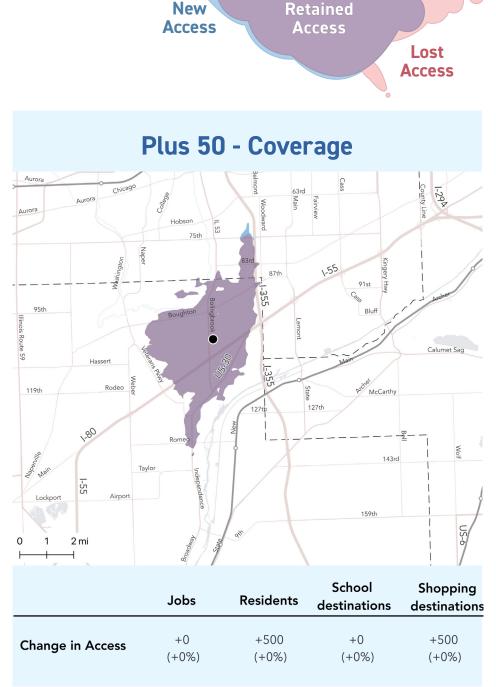
On a weekday in the daytime, how far could I go in 60 minutes by transit and walking, depending on the network concept, compared to where I can go now?

Starting location: Will County

200 S Bollingbrook Dr, Bollingbrook, IL





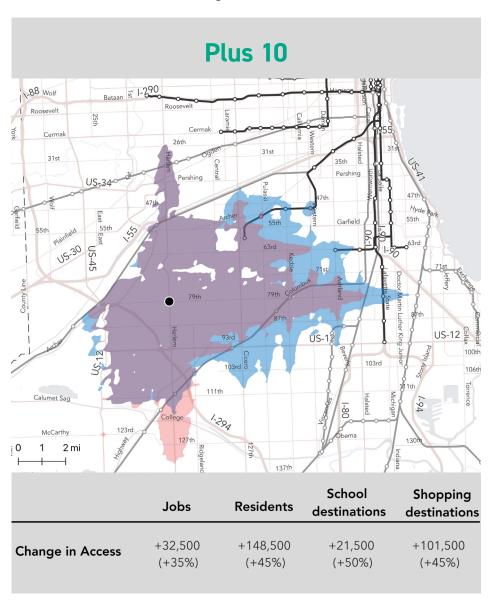


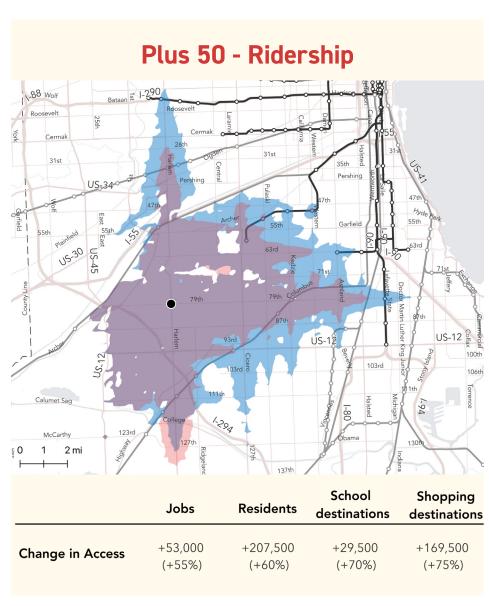
7 - Bridgeview - 79th & Harlem

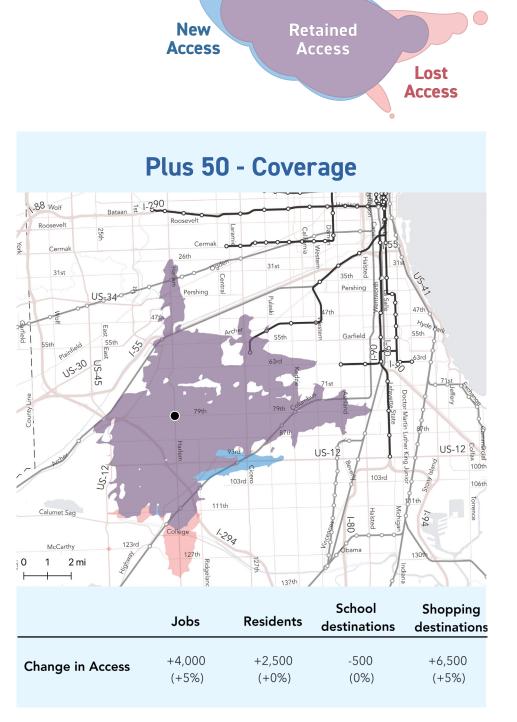
On a weekday in the daytime, how far could I go in 60 minutes by transit and walking, depending on the network concept, compared to where I can go now?

Starting location: Cook County

Harlem Ave & 79th St, Bridgeview, IL





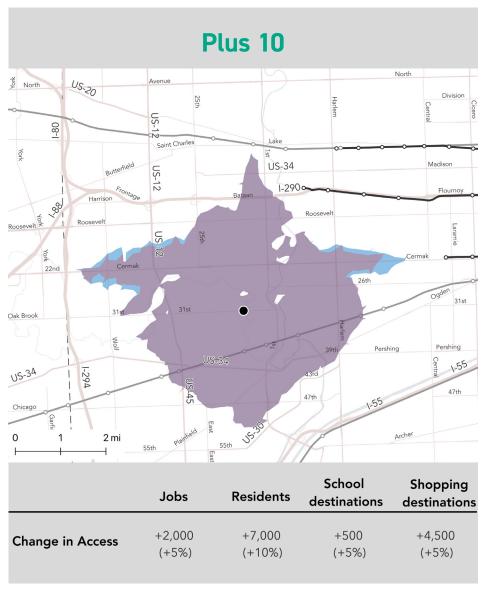


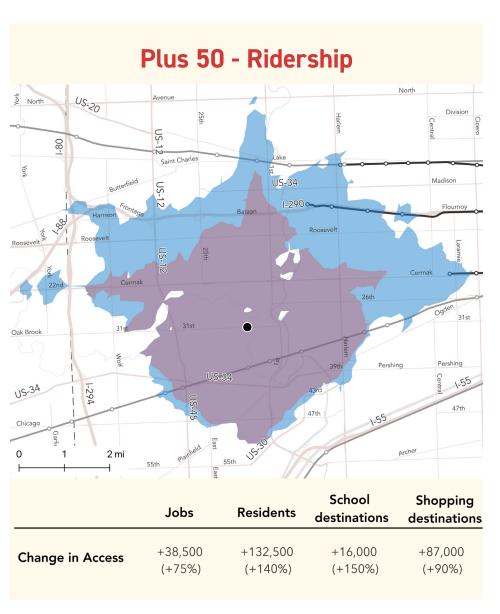
8 - Brookfield Zoo

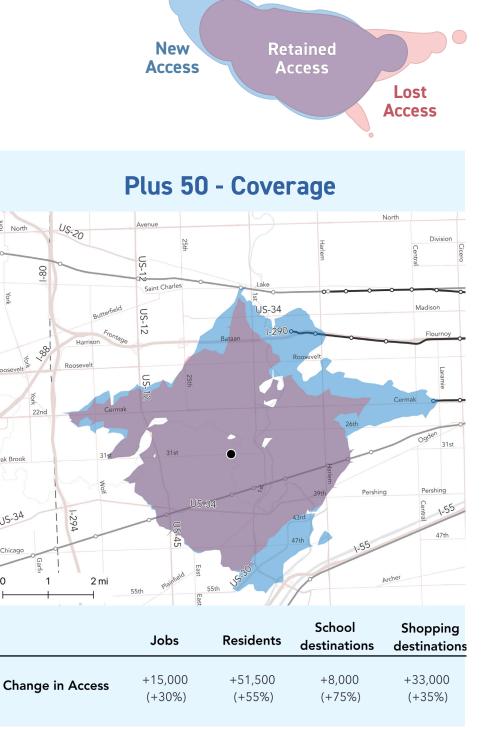
On a weekday in the daytime, how far could I go in 60 minutes by transit and walking, depending on the network concept, compared to where I can go now?

Starting location: Cook County

8300 31st St, Brookfield, IL





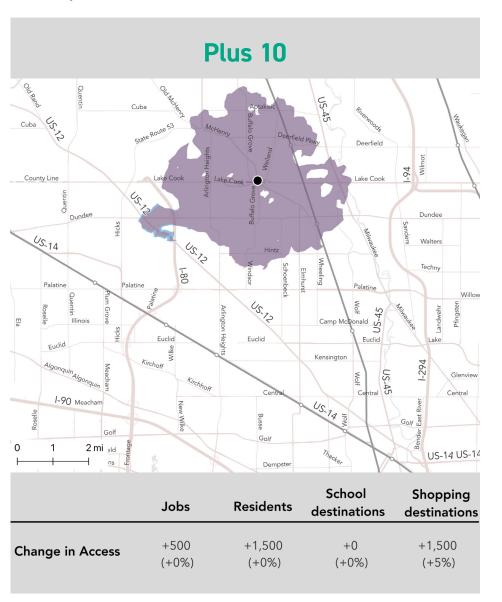


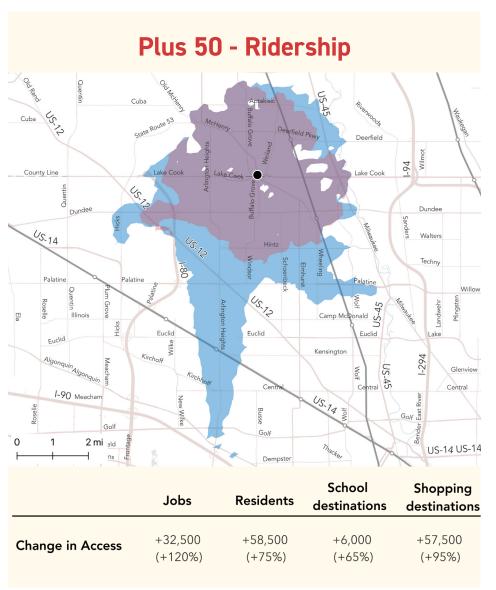
9 - Buffalo Grove Town Center

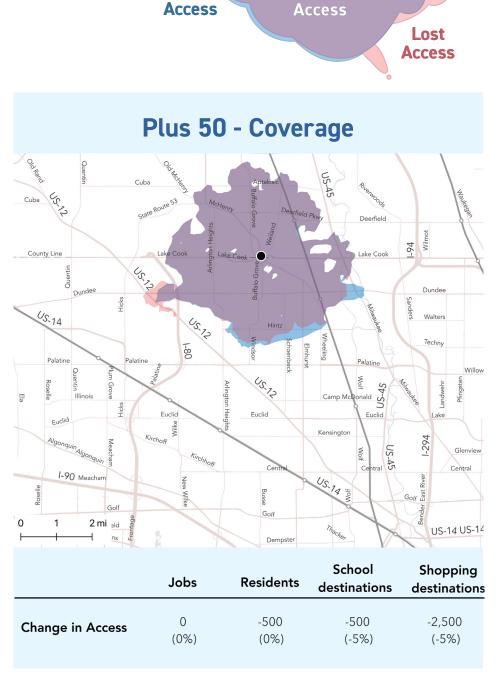
On a weekday in the daytime, how far could I go in 60 minutes by transit and walking, depending on the network concept, compared to where I can go now?

Starting location: Lake County

McHenry Rd & Lake Cook Rd, Buffalo Grove, IL







New

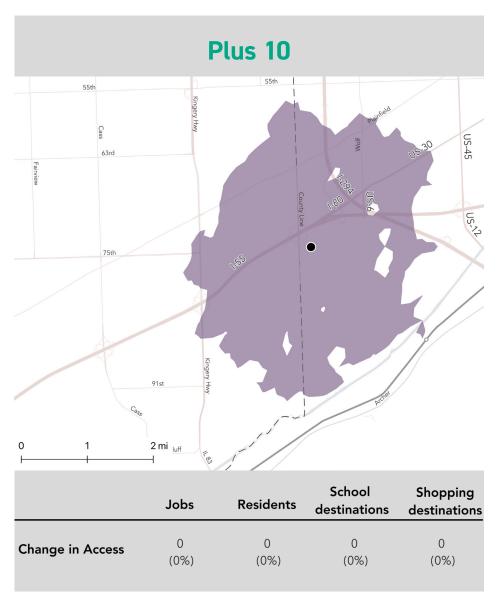
Retained

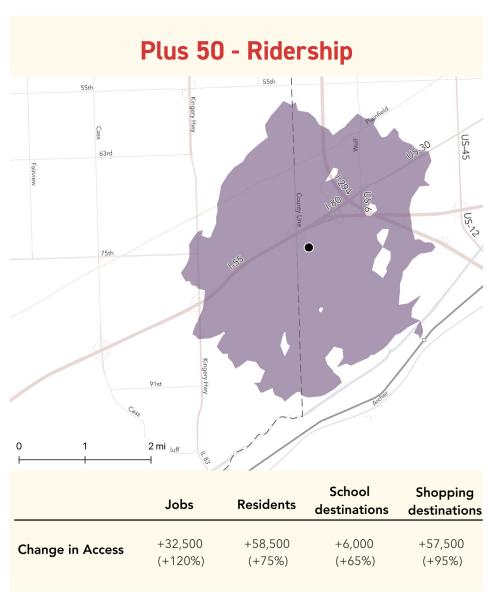
10 - Burr Ridge Village Center

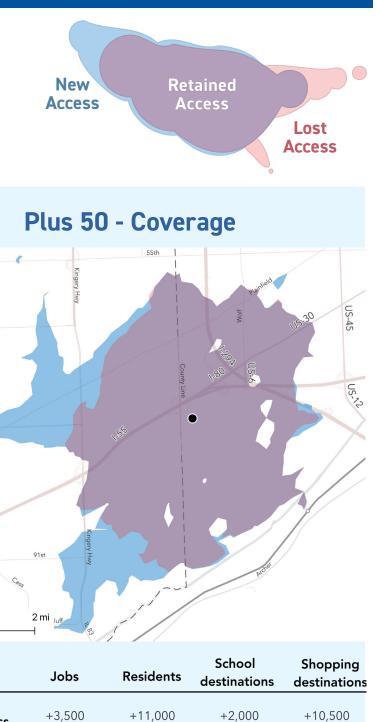
On a weekday in the daytime, **how far could I go in 60 minutes by transit** and walking, depending on the network concept, **compared to where I can go now?**

Starting location: Cook County

701 Village Center Dr, Burr Ridge, IL





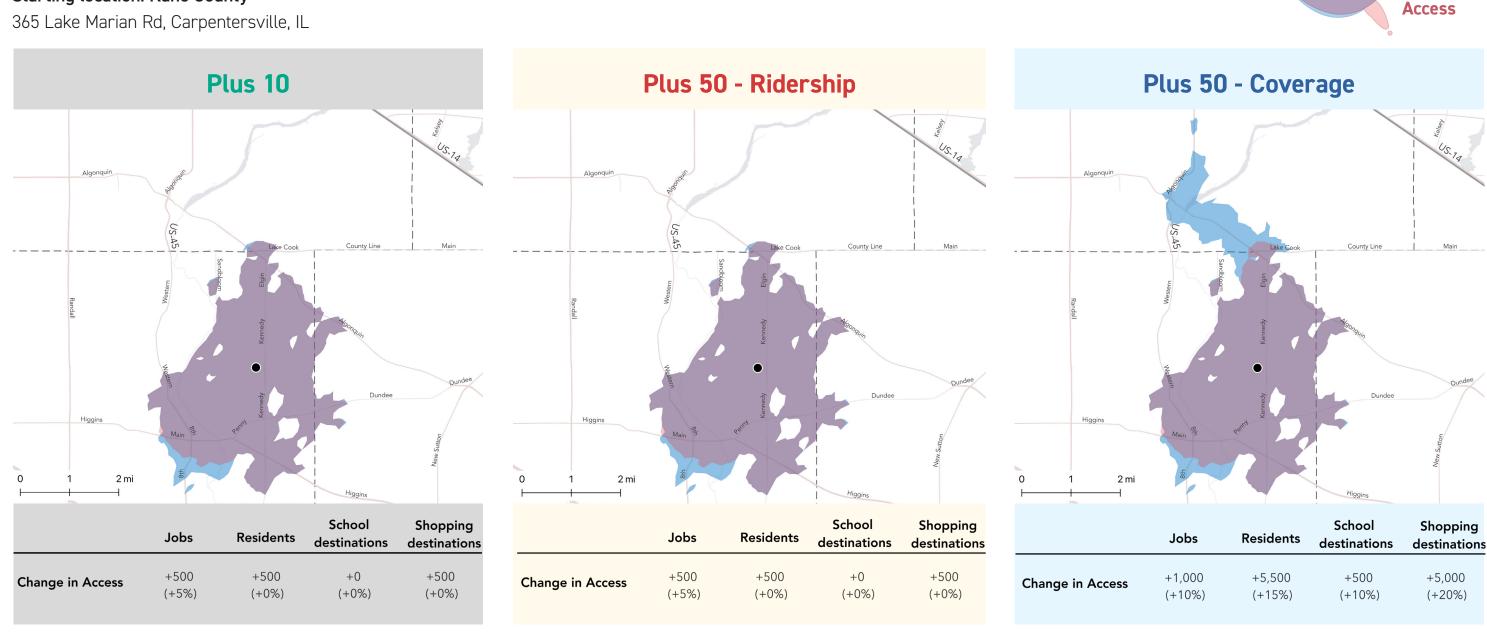


	Jobs	Residents	destinations	destination
Change in Access	+3,500 (+20%)	+11,000 (+55%)	+2,000 (+150%)	+10,500 (+45%)

11 - Carpentersville - Walmart

On a weekday in the daytime, how far could I go in 60 minutes by transit and walking, depending on the network concept, compared to where I can go now?

Starting location: Kane County



Travel time includes walking, waiting, and time spent on-board, including time spent transferring where applicable. Average waiting time at a stop is half the scheduled time between two buses or trains.

New

Access

Retained

Access

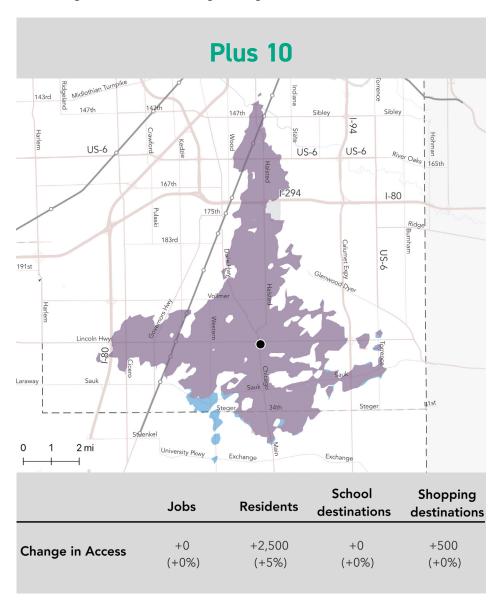
Lost

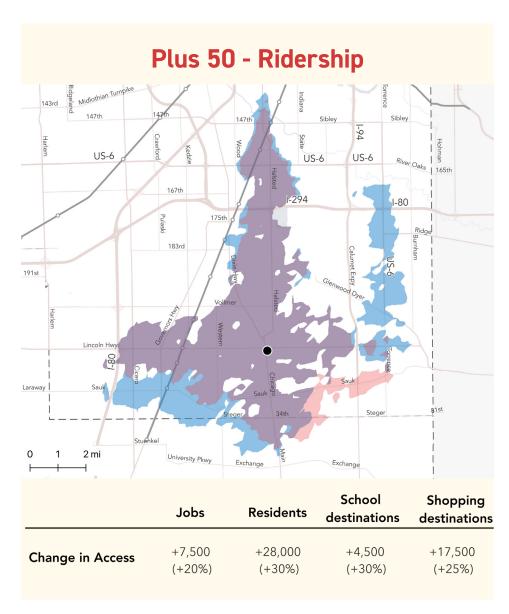
12 - Chicago Heights - Public Library

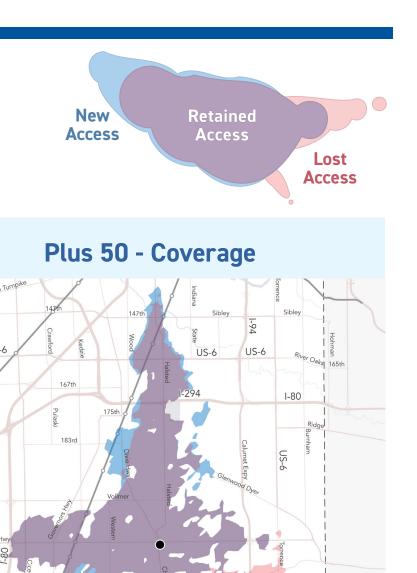
On a weekday in the daytime, how far could I go in 60 minutes by transit and walking, depending on the network concept, compared to where I can go now?

Starting location: Cook County

444 Ridgeland Ave, Chicago Ridge, IL







		Jobs	Residents	School destinations	Shopping destinations
Chang	e in Access	+4,500 (+15%)	+10,500 (+10%)	+1,500 (+10%)	+7,000 (+10%)

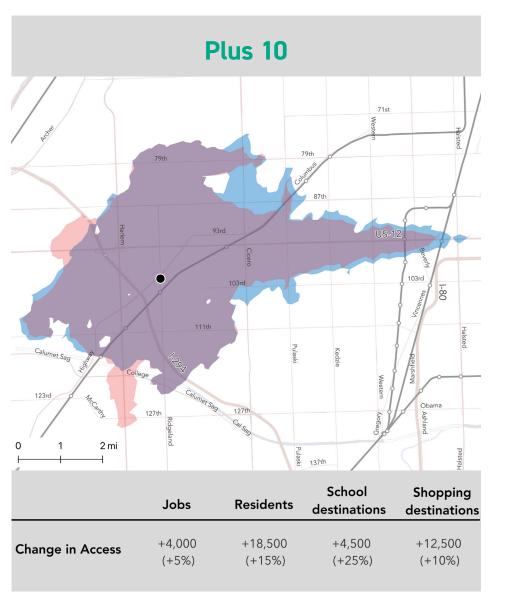
Travel time includes walking, waiting, and time spent on-board, including time spent transferring where applicable. Average waiting time at a stop is half the scheduled time between two buses or trains.

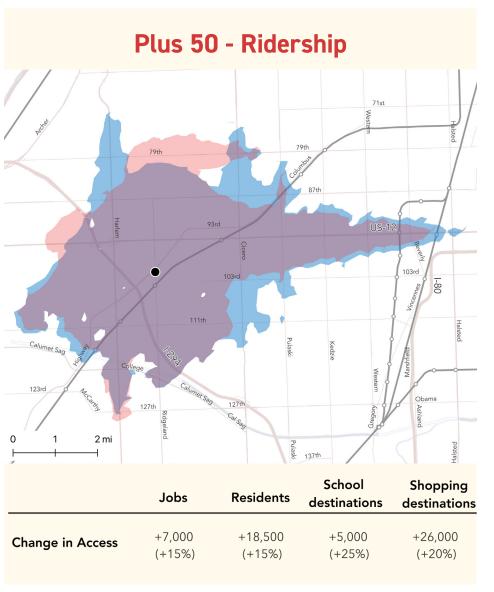
13 - Chicago Ridge Mall

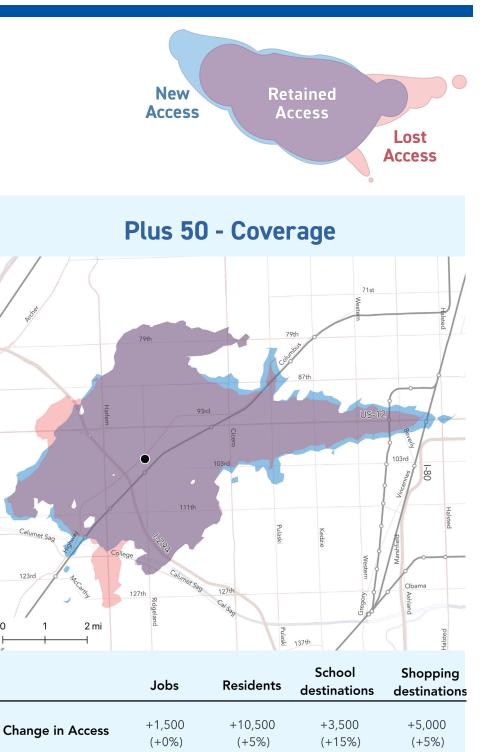
On a weekday in the daytime, how far could I go in 60 minutes by transit and walking, depending on the network concept, compared to where I can go now?

Starting location: Cook County

444 Ridgeland Ave, Chicago Ridge, IL





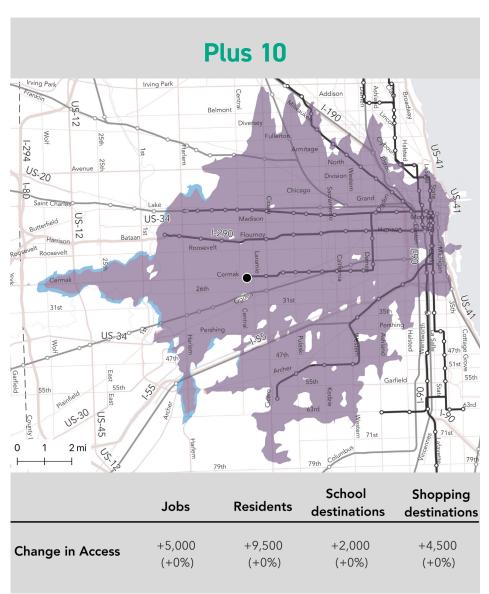


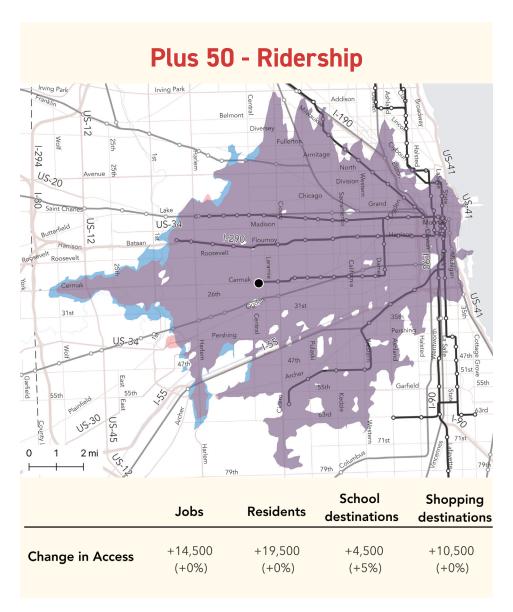
14 - Cicero - CTA 54th/Cermak Station

On a weekday in the daytime, how far could I go in 60 minutes by transit and walking, depending on the network concept, compared to where I can go now?

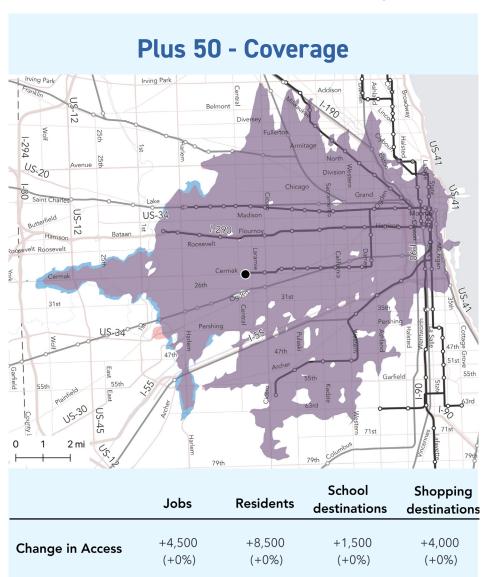
Starting location: Cook County

S 54th Ave & W Cermak Rd, Cicero, IL









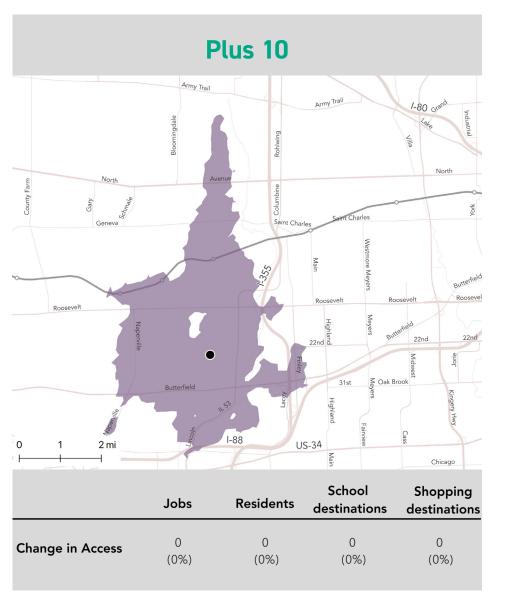
	Jobs	Residents	destinations	destinations
Change in Access	+4,500	+8,500	+1,500	+4,000
	(+0%)	(+0%)	(+0%)	(+0%)

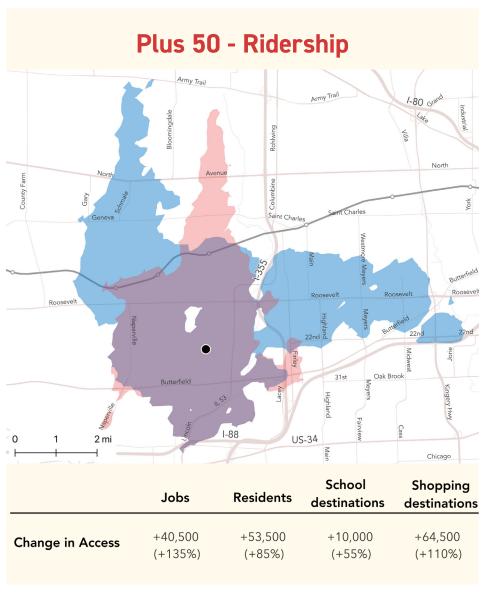
15 - College of DuPage

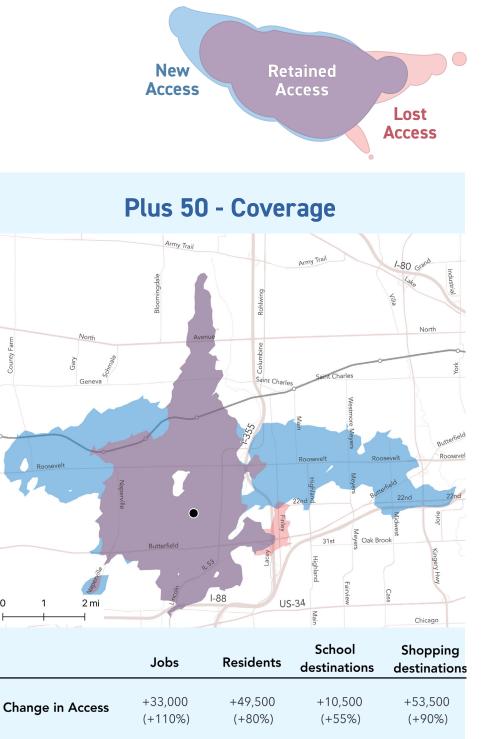
On a weekday in the daytime, how far could I go in 60 minutes by transit and walking, depending on the network concept, compared to where I can go now?

Starting location: DuPage County

425 Fawell Blvd, Glen Ellyn, IL





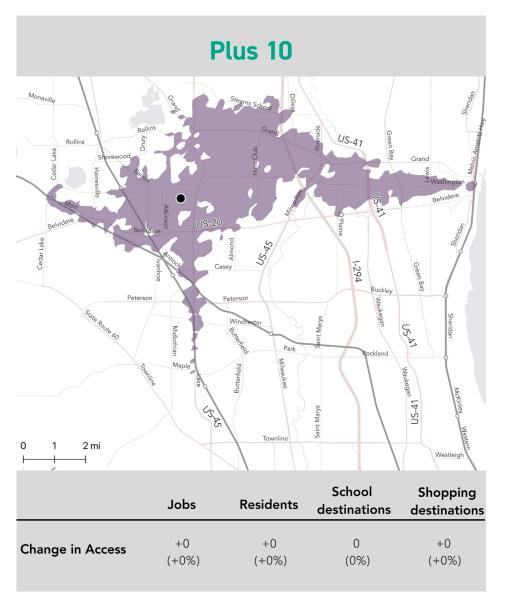


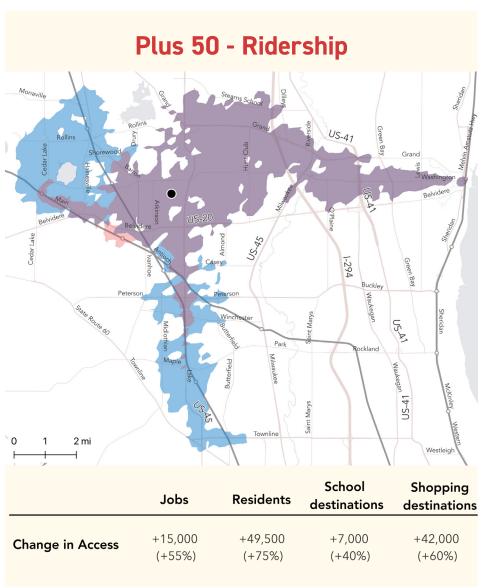
16 - College of Lake County - Grayslake

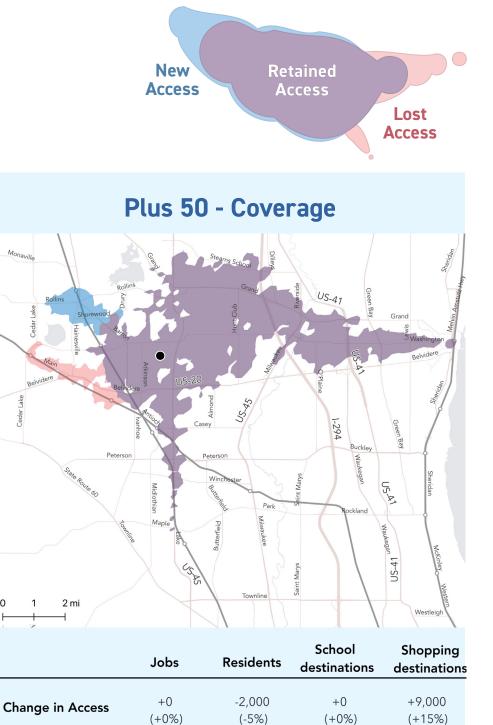
On a weekday in the daytime, how far could I go in 60 minutes by transit and walking, depending on the network concept, compared to where I can go now?

Starting location: Lake County

19351 W Washington St, Grayslake, IL





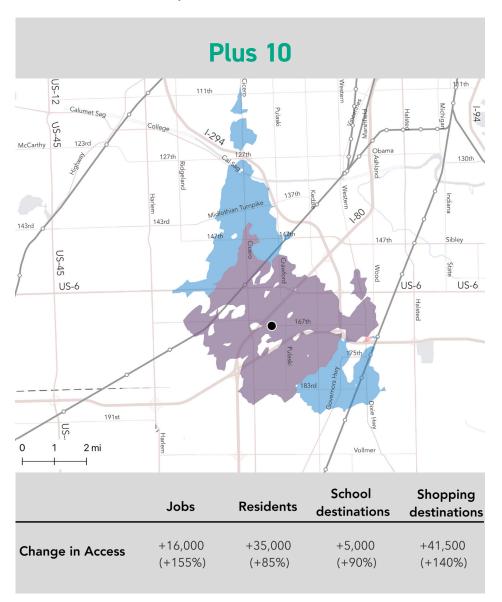


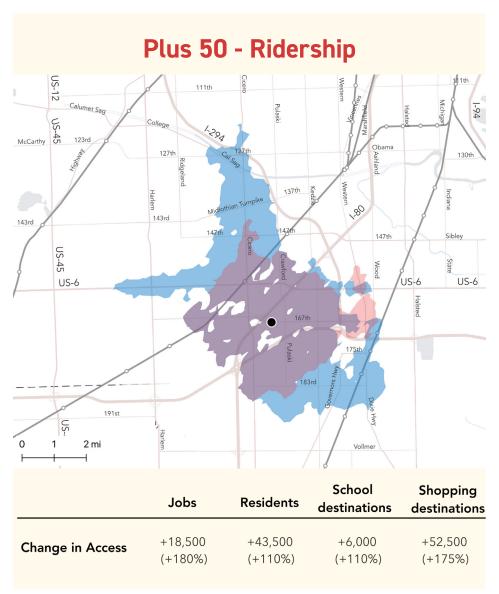
17 - Country Club Hills - Walmart

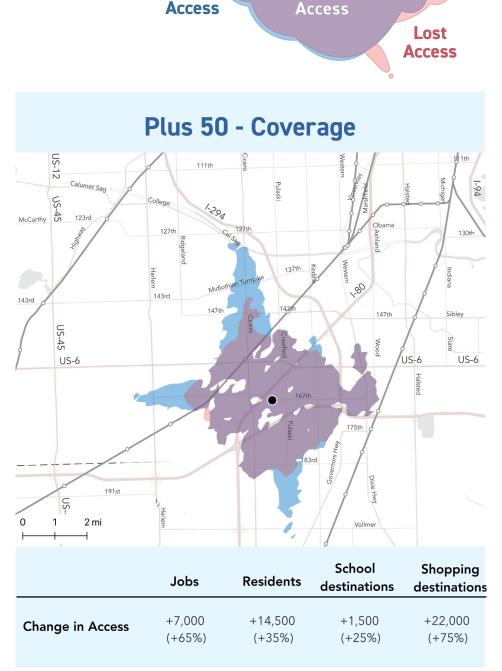
On a weekday in the daytime, how far could I go in 60 minutes by transit and walking, depending on the network concept, compared to where I can go now?

Starting location: Cook County

4005 167th St, Country Club Hills, IL







New

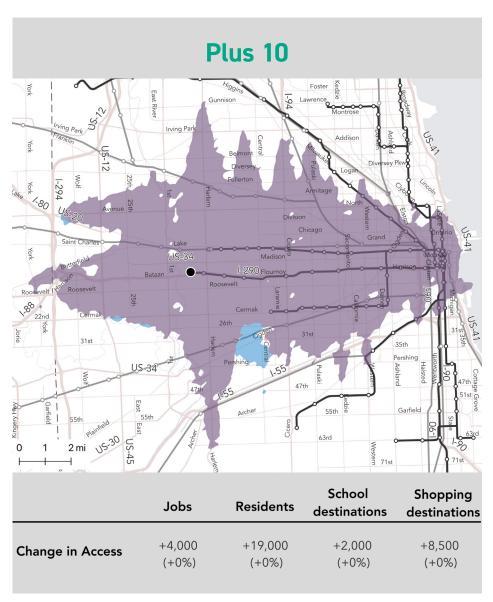
Retained

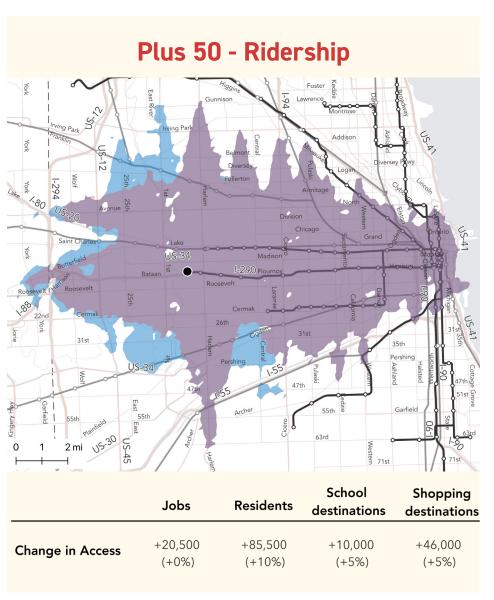
18 - CTA Forest Park Station

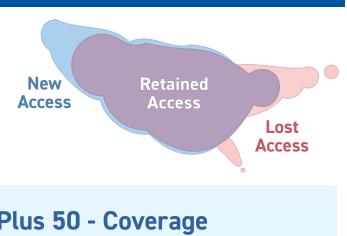
On a weekday in the daytime, how far could I go in 60 minutes by transit and walking, depending on the network concept, compared to where I can go now?

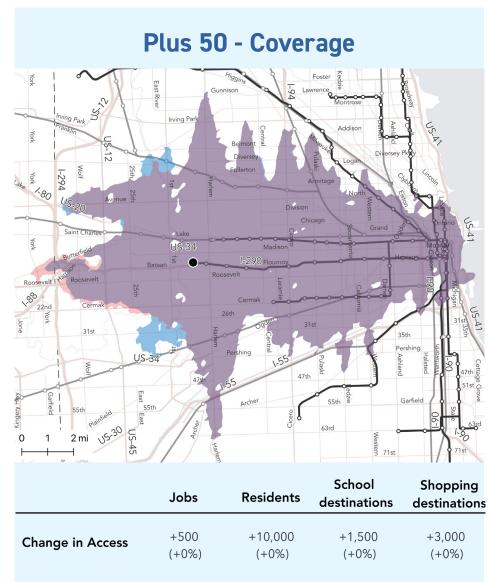
Starting location: Cook County

711 Des Plaines Ave, Forest Park, IL







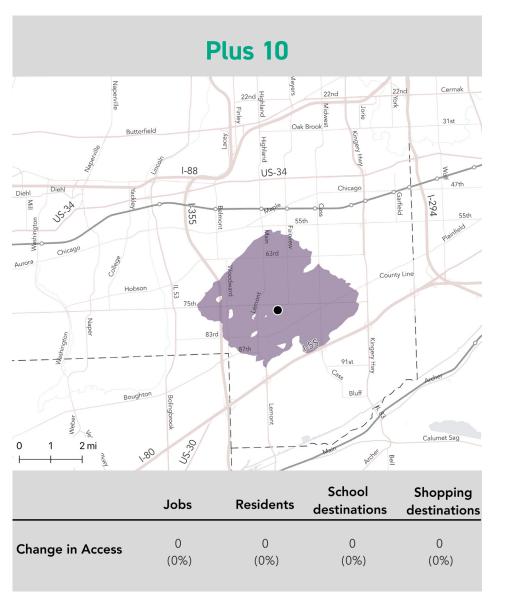


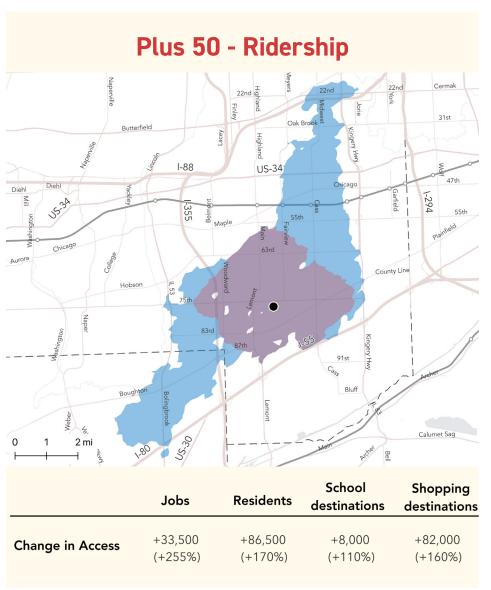
19 - Darien - Walmart

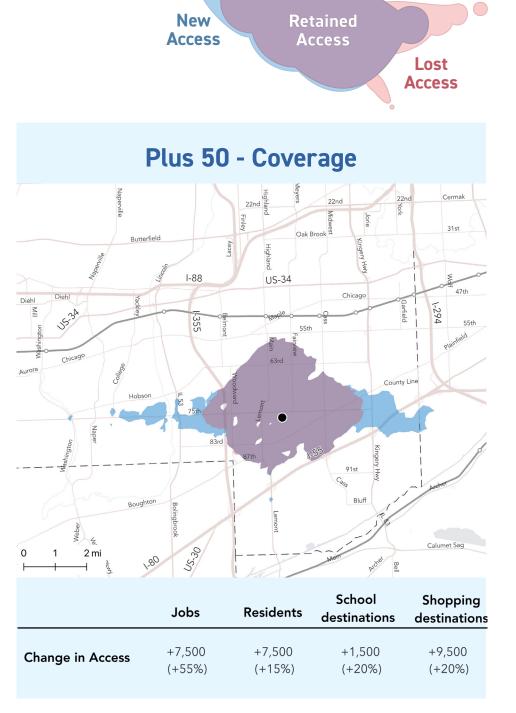
On a weekday in the daytime, how far could I go in 60 minutes by transit and walking, depending on the network concept, compared to where I can go now?

Starting location: DuPage County

2189 75th St Darien, IL





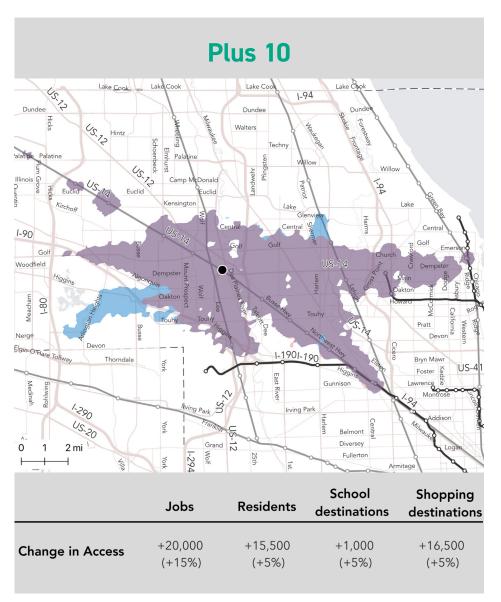


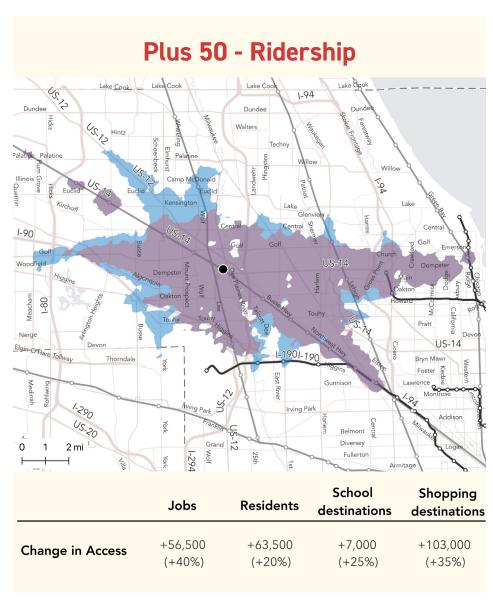
20 - Des Plaines - Downtown

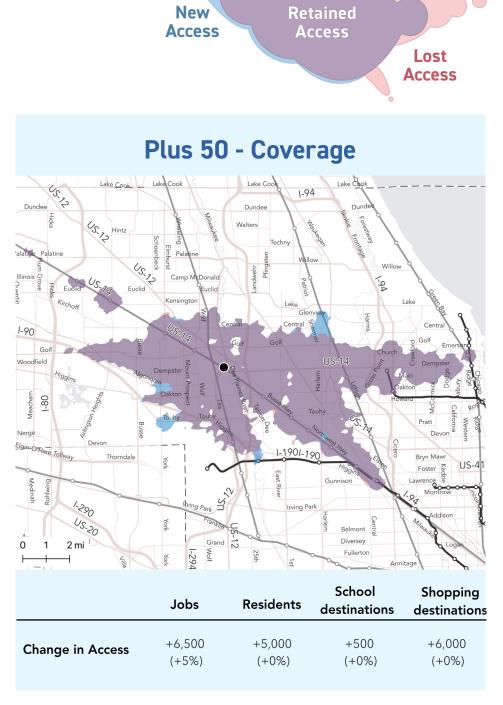
On a weekday in the daytime, how far could I go in 60 minutes by transit and walking, depending on the network concept, compared to where I can go now?

Starting location: Cook County

Miner St & Lee St, Des Plaines, IL





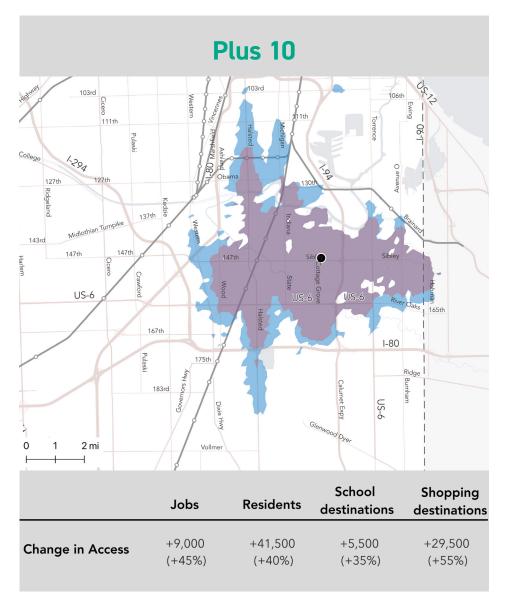


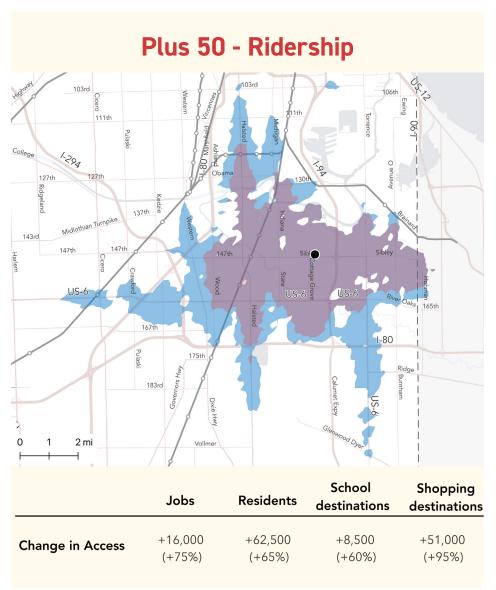
21 - Dolton - Food4Less

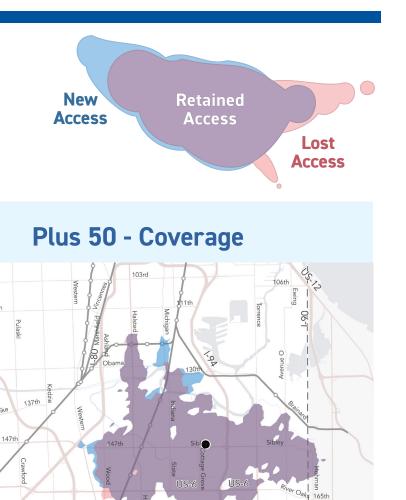
On a weekday in the daytime, how far could I go in 60 minutes by transit and walking, depending on the network concept, compared to where I can go now?

Starting location: Cook County

1000 Sibley Blvd, Dolton, IL







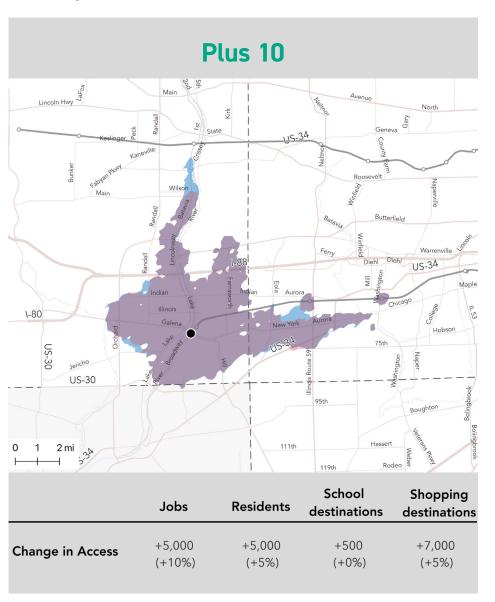
	Jobs	Residents	School destinations	Shopping destinations
Change in Access	0 (0%)	+3,500 (+5%)	+0 (+0%)	+1,000 (+0%)

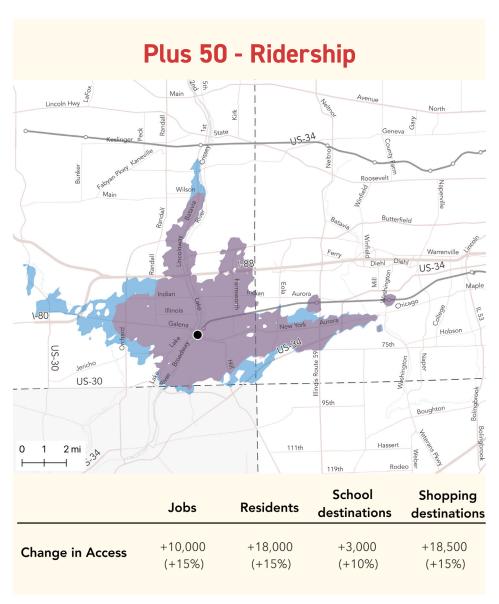
22 - Downtown Aurora

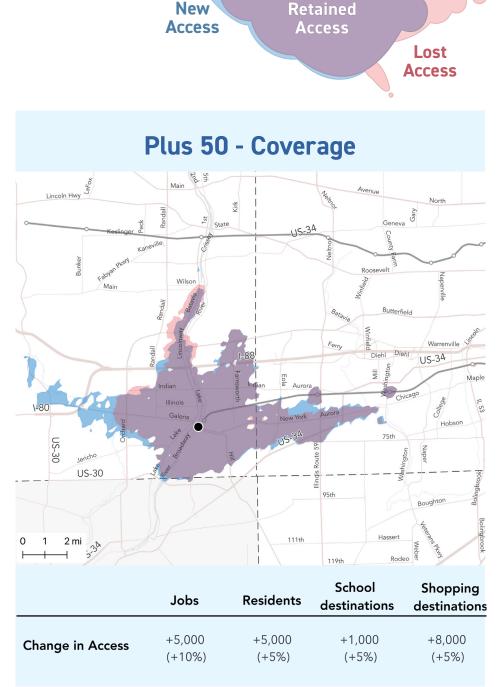
On a weekday in the daytime, how far could I go in 60 minutes by transit and walking, depending on the network concept, compared to where I can go now?

Starting location: Kane County

Broadway & Galena Blvd, Aurora, IL





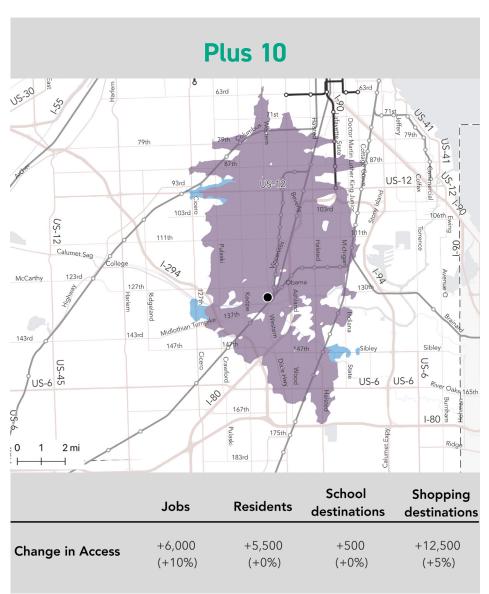


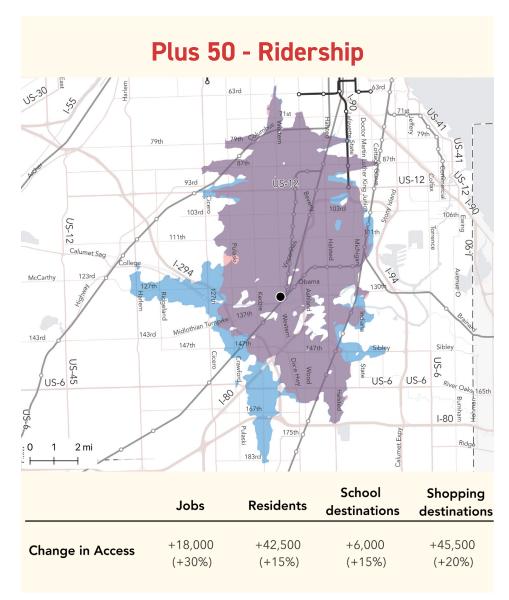
23 - Downtown Blue Island

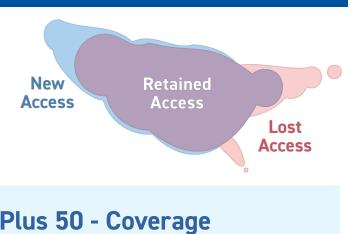
On a weekday in the daytime, how far could I go in 60 minutes by transit and walking, depending on the network concept, compared to where I can go now?

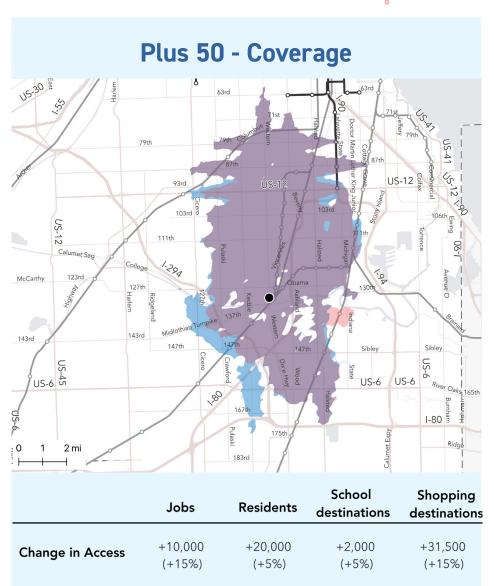
Starting location: Cook County

Western Ave & New St, Blue Island, IL







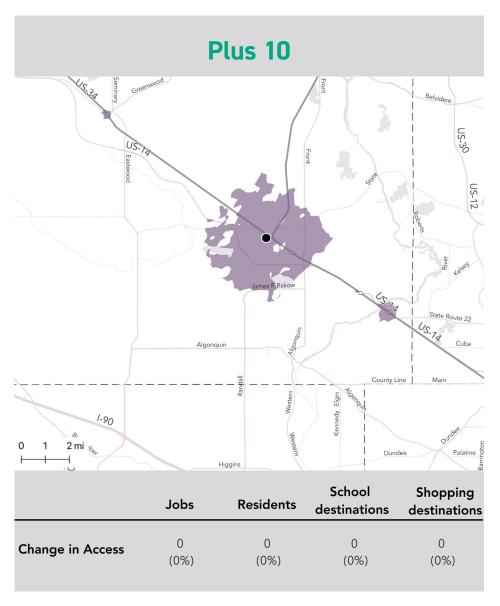


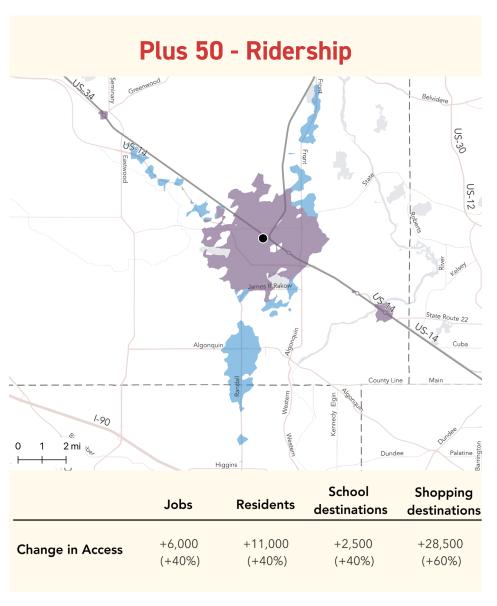
24 - Downtown Crystal Lake

On a weekday in the daytime, how far could I go in 60 minutes by transit and walking, depending on the network concept, compared to where I can go now?

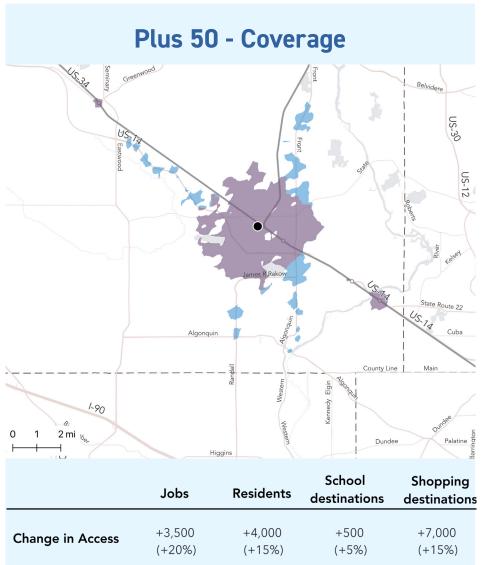
Starting location: McHenry County

Williams St & Brink St, Crystal Lake, IL







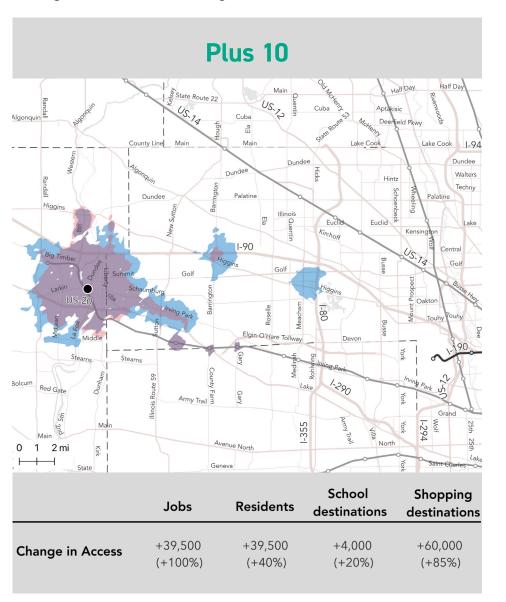


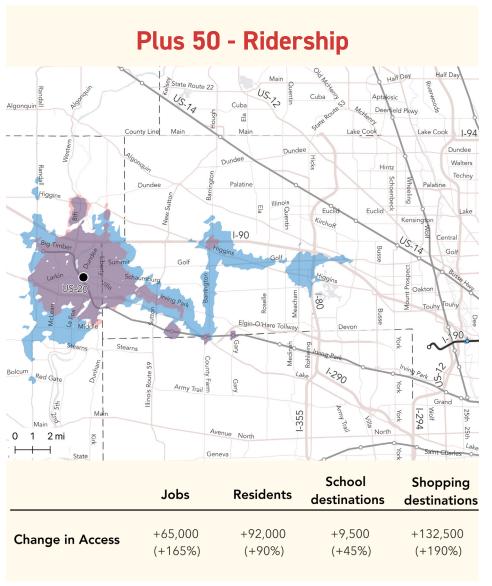
25 - Downtown Elgin

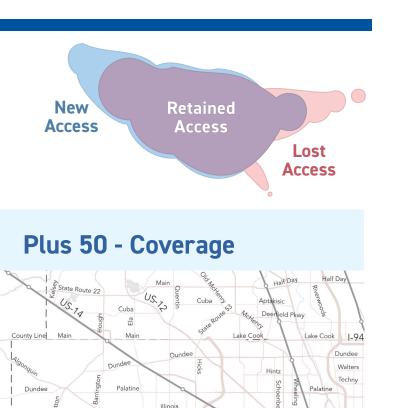
On a weekday in the daytime, how far could I go in 60 minutes by transit and walking, depending on the network concept, compared to where I can go now?

Starting location: Kane County

Chicago St & S Grove St, Elgin, IL







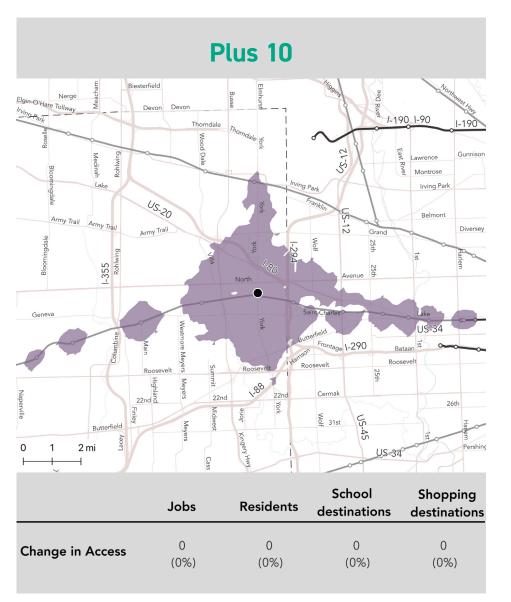
	Jobs	Residents	School destinations	Shopping destinations
Change in Access	+34,000	+39,500	+4,000	+50,500
	(+85%)	(+40%)	(+20%)	(+75%)

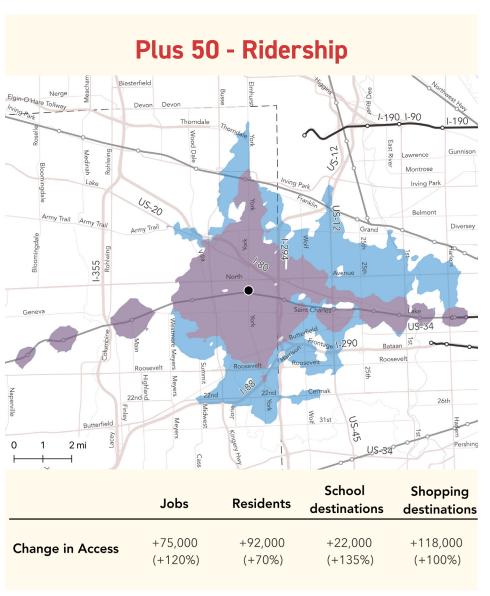
26 - Downtown Elmhurst

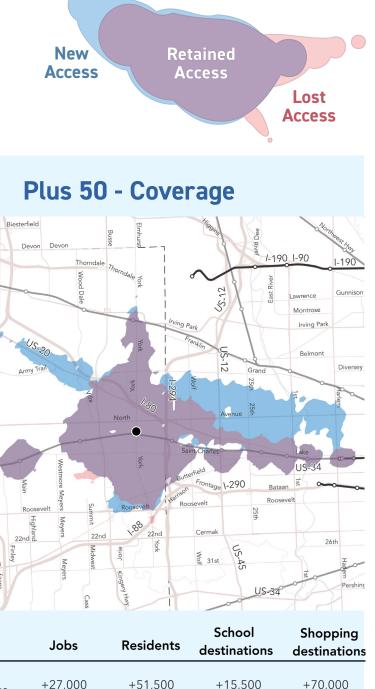
On a weekday in the daytime, how far could I go in 60 minutes by transit and walking, depending on the network concept, compared to where I can go now?

Starting location: DuPage County

N York St & Schiller St, Elmhurst, IL







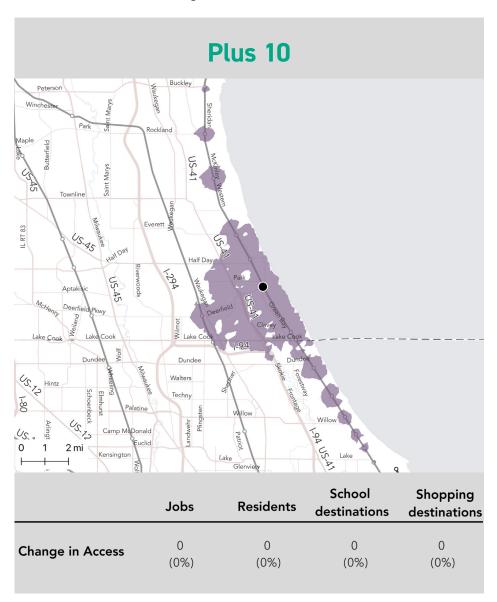
Change in Access +27,000 +51,500 +15,500 +70,000 (+45%) (+40%) (+95%) (+60%)		Jobs	Residents	destinations	destination
	Change in Access		,	, - , -	,

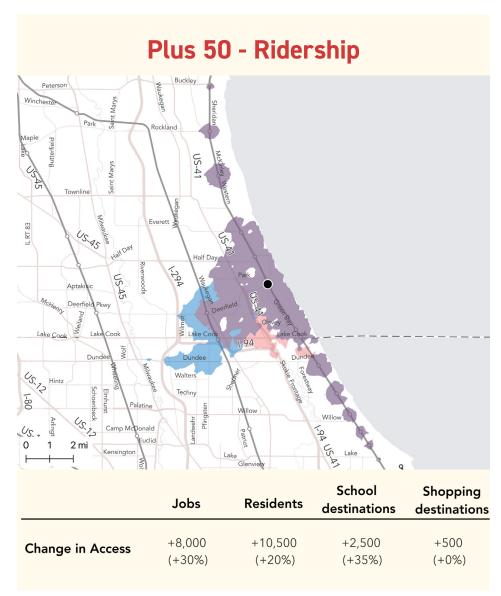
27 - Downtown Highland Park

On a weekday in the daytime, how far could I go in 60 minutes by transit and walking, depending on the network concept, compared to where I can go now?

Starting location: Lake County

Central Ave & 1st St, Highland Park, IL





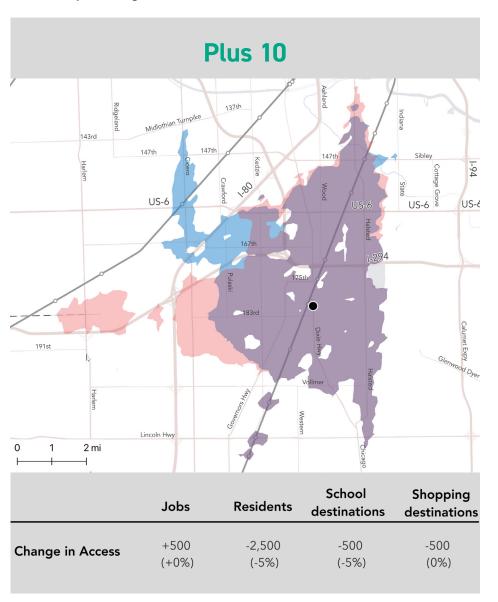


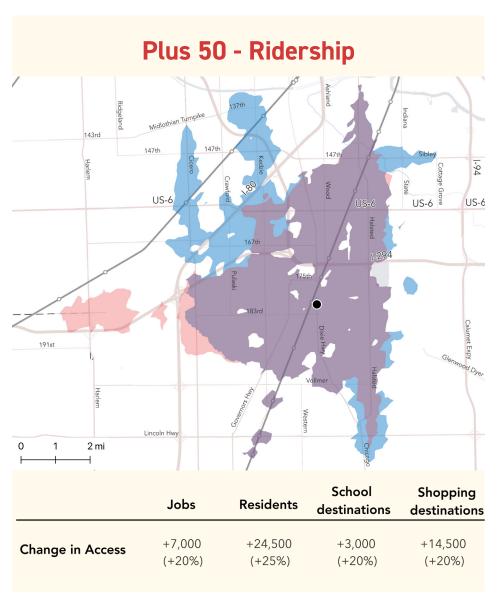
28 - Downtown Homewood

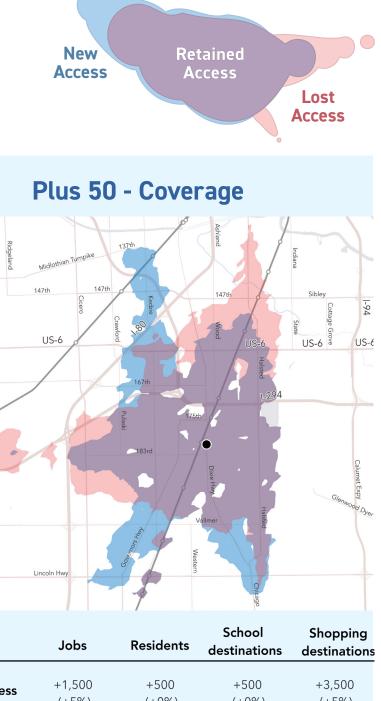
On a weekday in the daytime, how far could I go in 60 minutes by transit and walking, depending on the network concept, compared to where I can go now?

Starting location: Cook County

Dixie Hwy & Ridge Rd, Homewood, IL







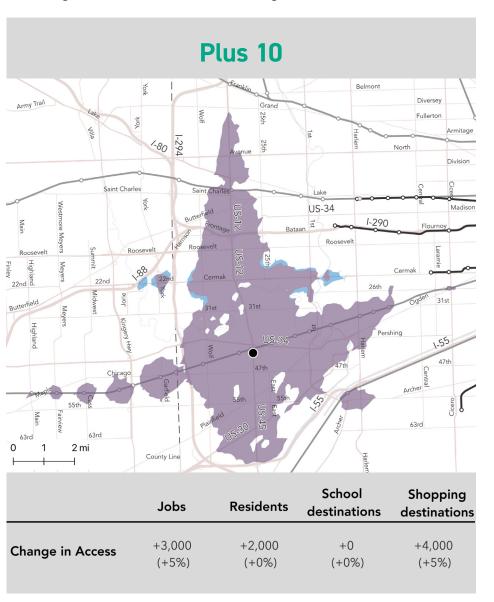
Change in Access +1,500 +500 +500 +3,50 (+5%) (+0%) (+0%) (+5%)

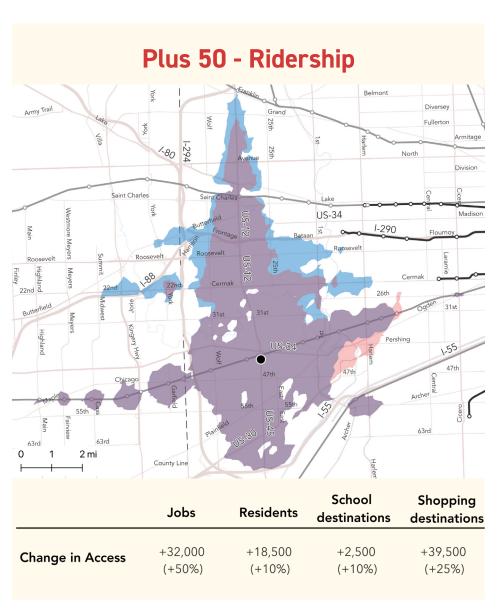
29 - Downtown LaGrange

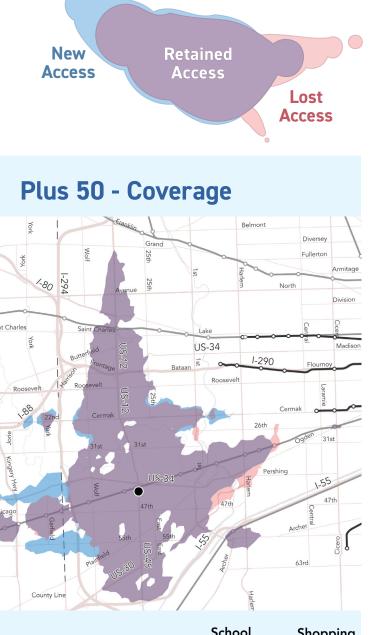
On a weekday in the daytime, how far could I go in 60 minutes by transit and walking, depending on the network concept, compared to where I can go now?

Starting location: Cook County

LaGrange Rd & Harris Ave, LaGrange, IL







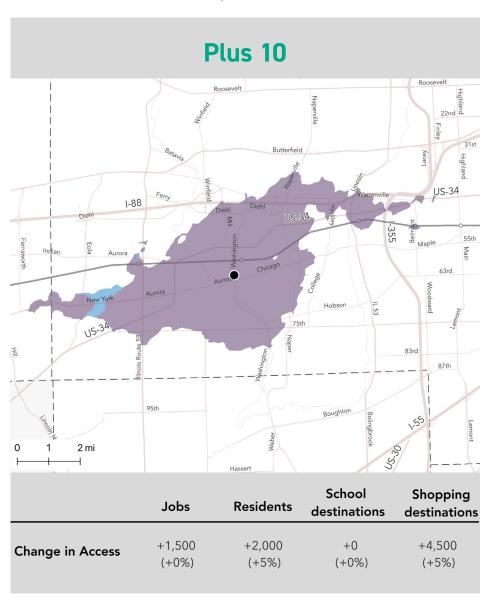
	Jobs	Residents	School destinations	Shopping destination:
Change in Access	+6,000 (+10%)	+2,500 (+0%)	+1,000 (+5%)	+4,000 (+5%)

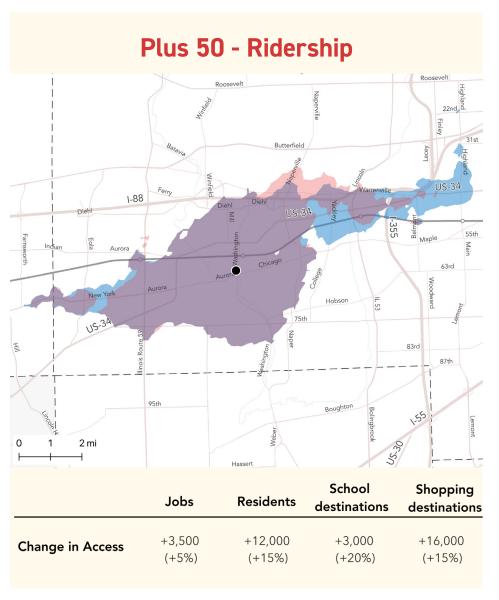
30 - Downtown Naperville

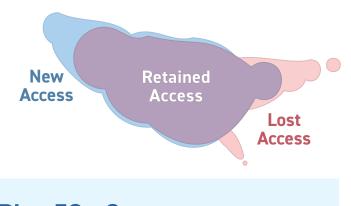
On a weekday in the daytime, **how far could I go in 60 minutes by transit** and walking, depending on the network concept, **compared to where I can go now?**

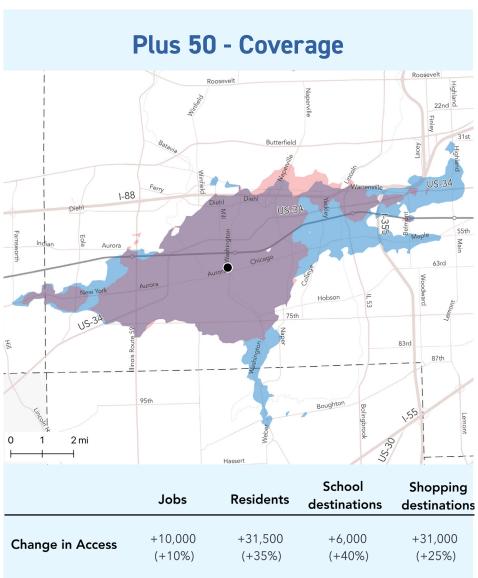
Starting location: DuPage County

Main St & Jefferson Ave, Naperville, IL







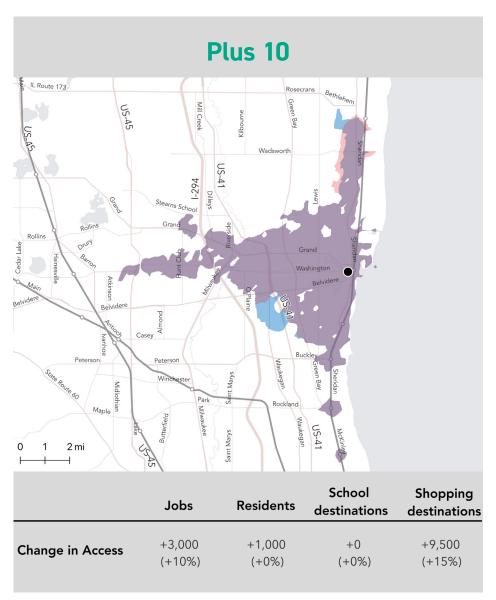


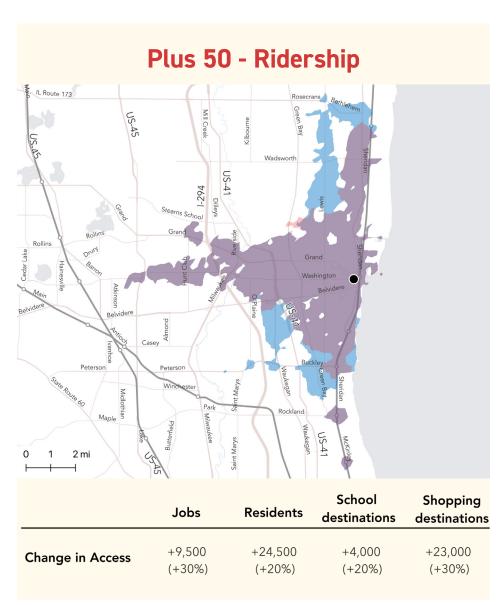
31 - Downtown Waukegan

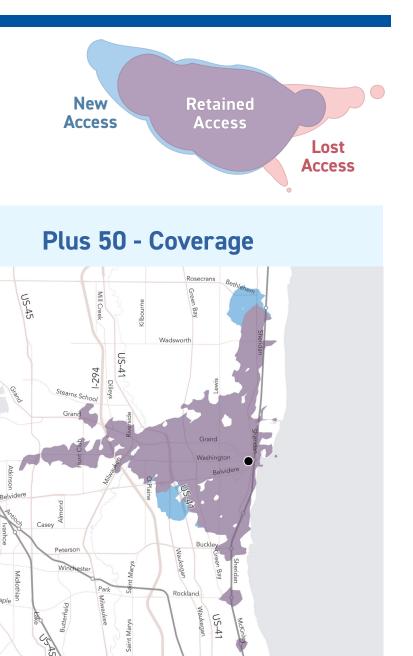
On a weekday in the daytime, how far could I go in 60 minutes by transit and walking, depending on the network concept, compared to where I can go now?

Starting location: Lake County

Washington St & County St, Waukegan, IL







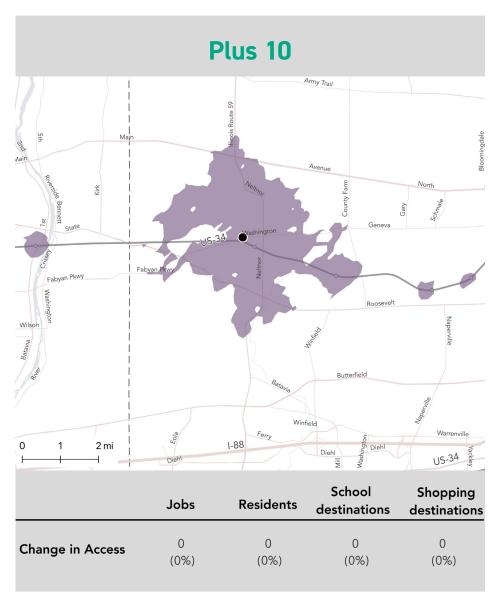
	Jobs	Residents	School destinations	Shopping destinations
Change in Access	+4,000	+7,500	+1,500	+13,000
	(+10%)	(+5%)	(+10%)	(+15%)

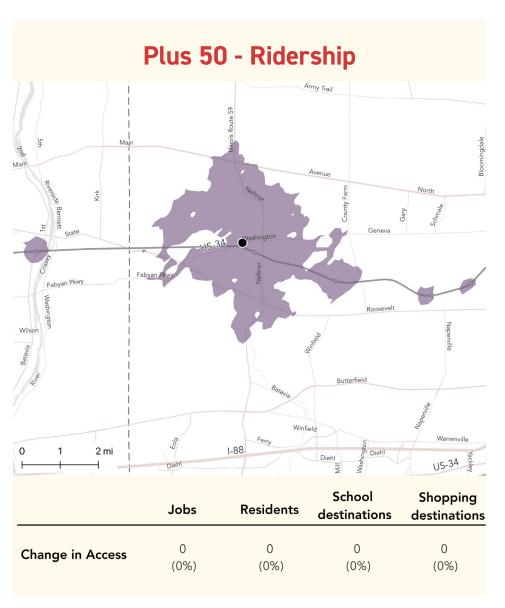
32 - Downtown West Chicago

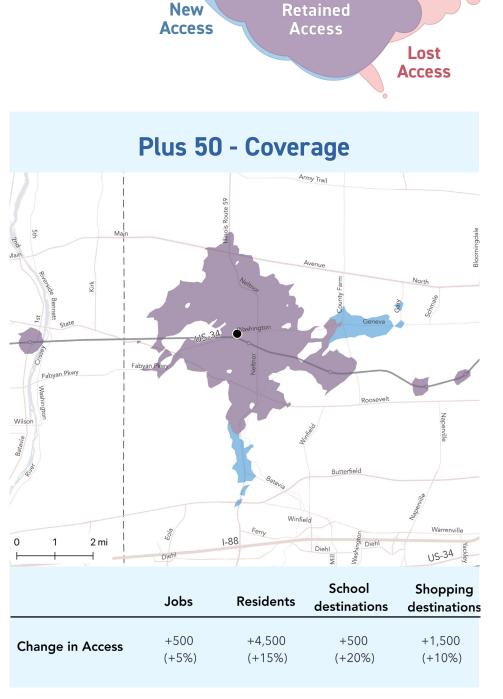
On a weekday in the daytime, how far could I go in 60 minutes by transit and walking, depending on the network concept, compared to where I can go now?

Starting location: DuPage County

Main St & Washington St, West Chicago, IL





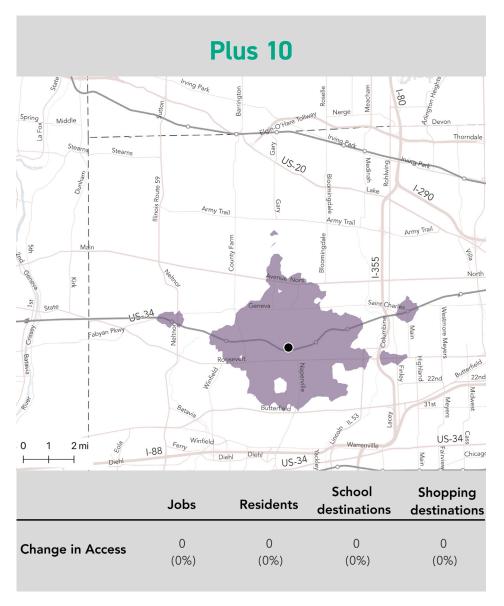


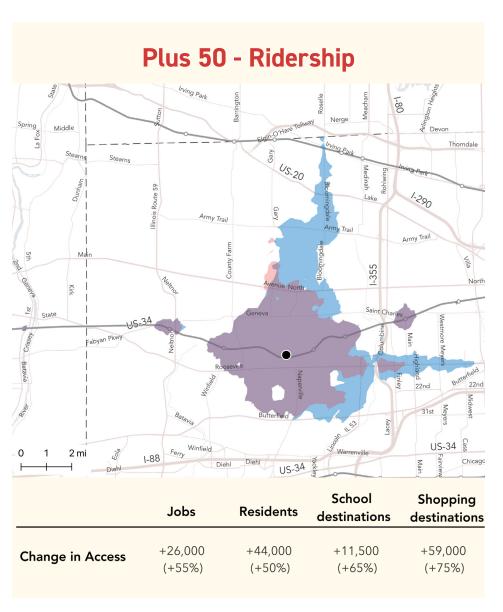
33 - Downtown Wheaton

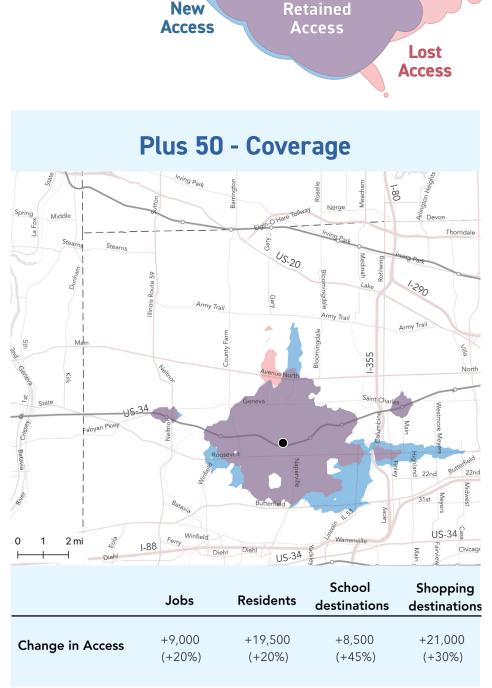
On a weekday in the daytime, how far could I go in 60 minutes by transit and walking, depending on the network concept, compared to where I can go now?

Starting location: DuPage County

Wesley St & Wheaton Ave, Wheaton, IL





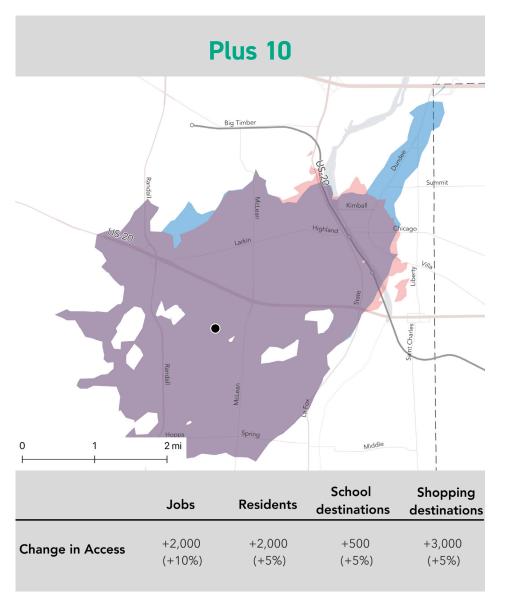


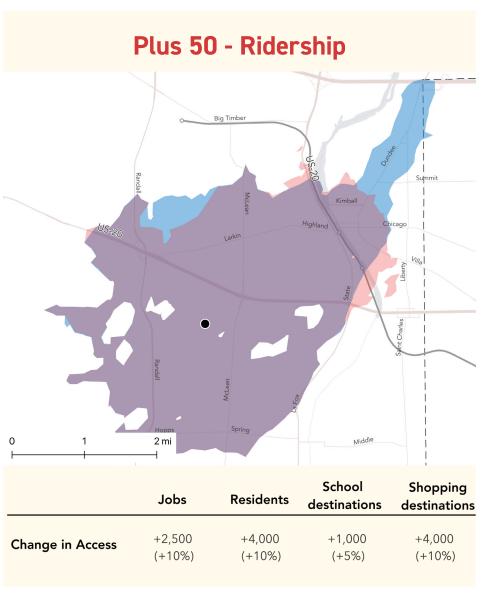
34 - Elgin Community College

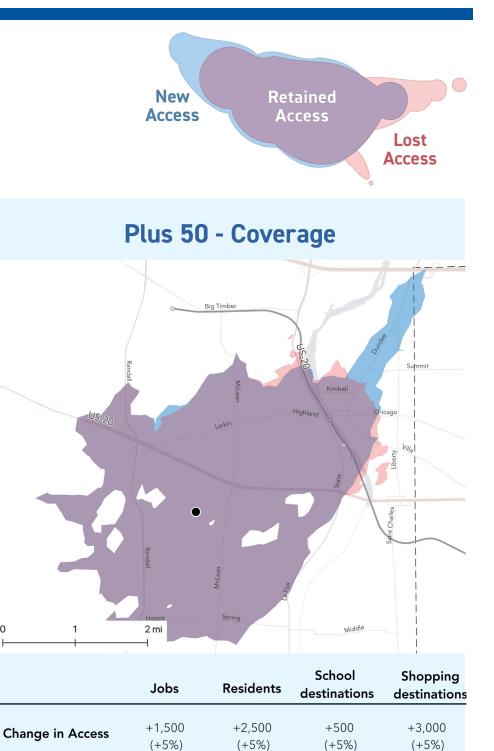
On a weekday in the daytime, how far could I go in 60 minutes by transit and walking, depending on the network concept, compared to where I can go now?

Starting location: Kane County

100 Spartan Dr, Elgin, IL





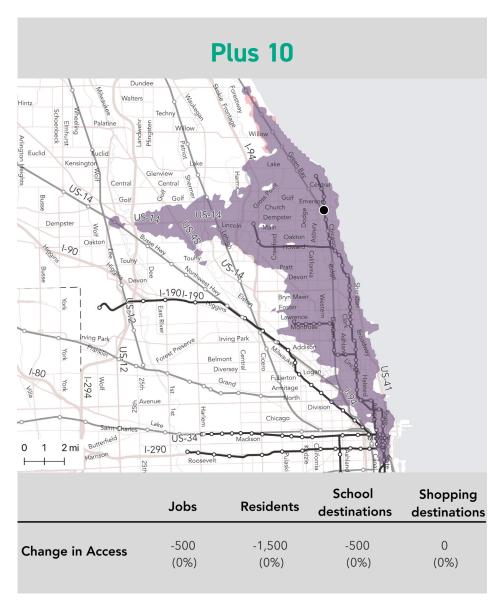


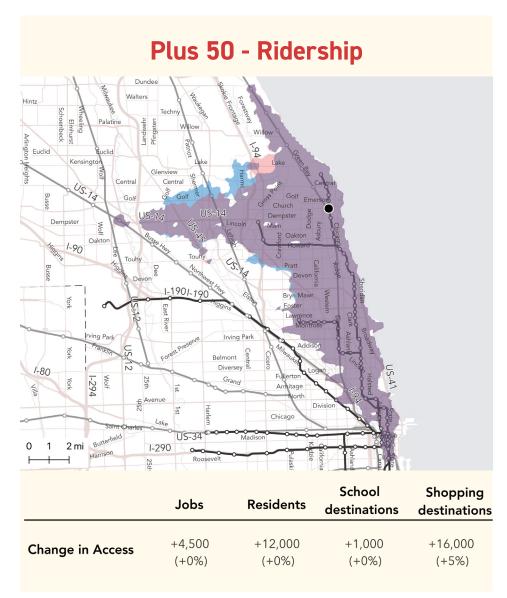
35 - Evanston - Downtown

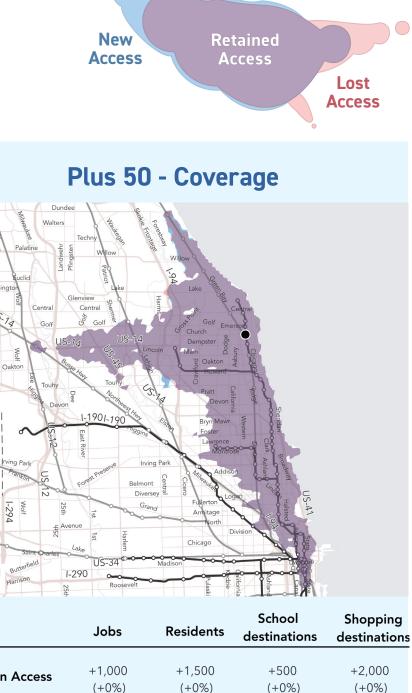
On a weekday in the daytime, how far could I go in 60 minutes by transit and walking, depending on the network concept, compared to where I can go now?

Starting location: Cook County

Benson Ave & Church St, Evanston, IL







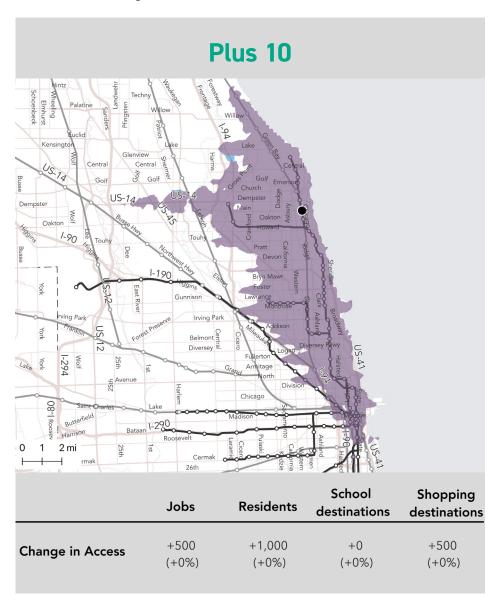
	Jobs	Residents	destinations	destination
Change in Access	+1,000 (+0%)	+1,500 (+0%)	+500 (+0%)	+2,000 (+0%)

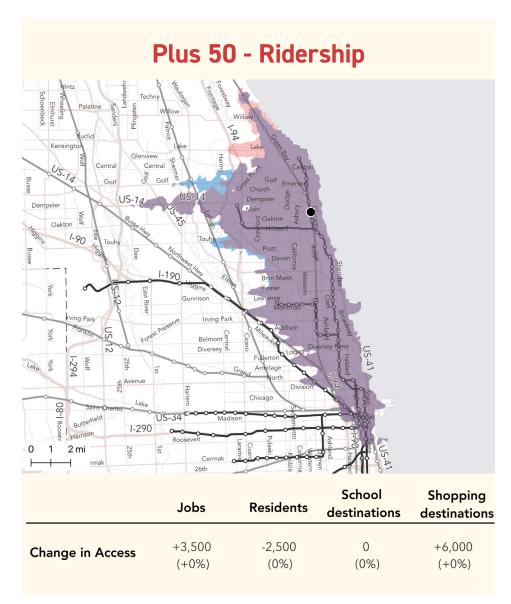
36 - Evanston - Main

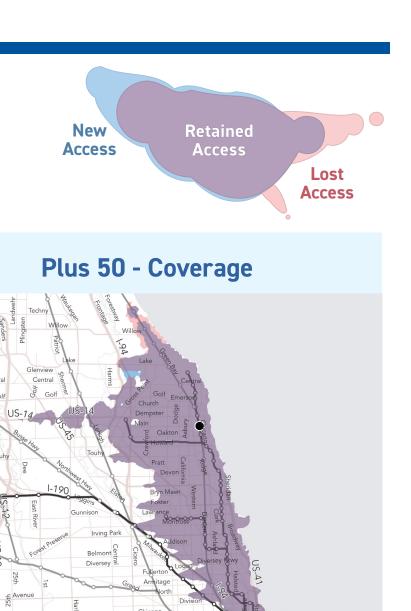
On a weekday in the daytime, how far could I go in 60 minutes by transit and walking, depending on the network concept, compared to where I can go now?

Starting location: Cook County

Main St & Chicago Ave, Evanston, IL







	Jobs	Residents	destinations	destinations
Change in Access	+0 (+0%)	-1,000 (0%)	+0 (+0%)	-1,000 (0%)

Travel time includes walking, waiting, and time spent on-board, including time spent transferring where applicable. Average waiting time at a stop is half the scheduled time between two buses or trains.

School

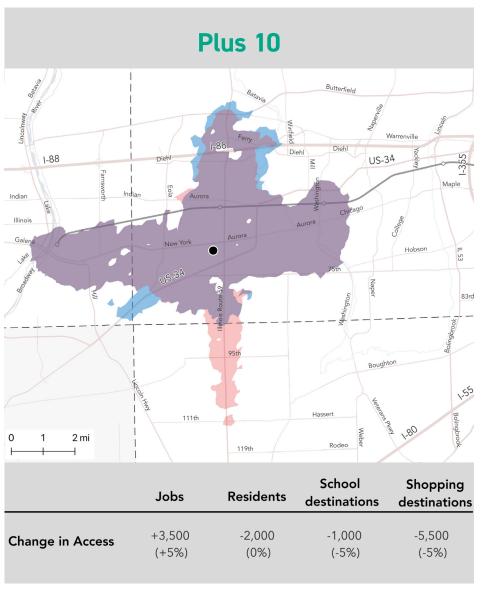
Shopping

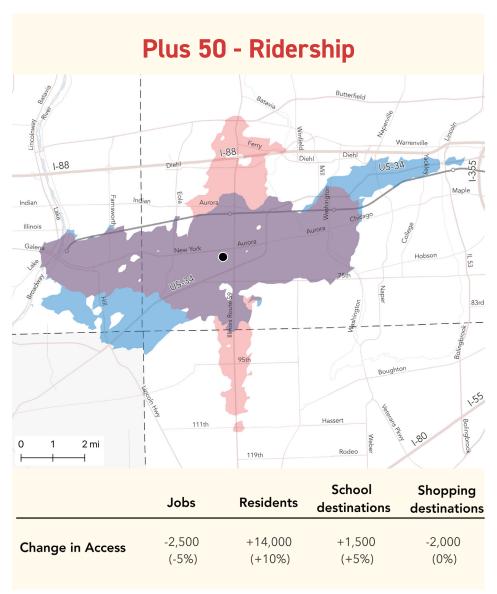
37 - Fox Valley Mall

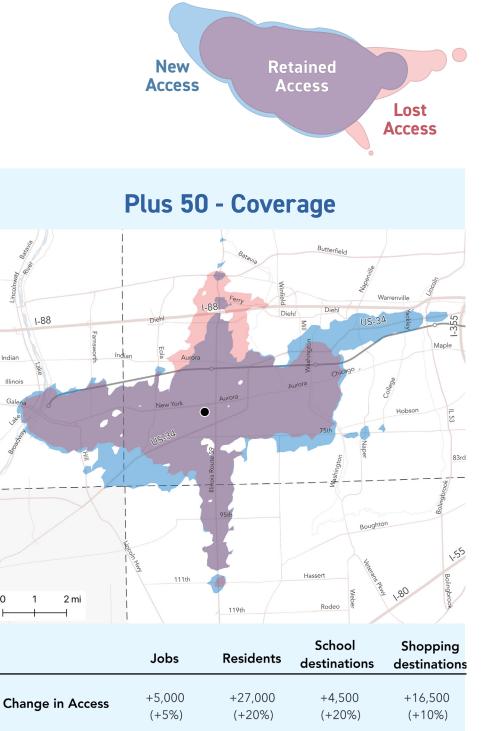
On a weekday in the daytime, how far could I go in 60 minutes by transit and walking, depending on the network concept, compared to where I can go now?

Starting location: DuPage County

195 Fox Valley Center Dr, Aurora, IL





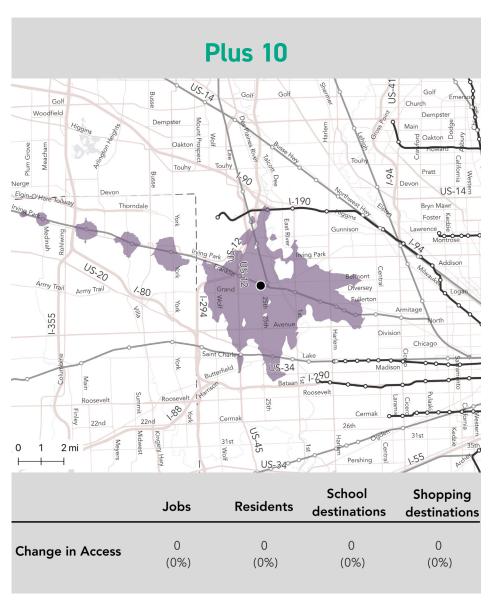


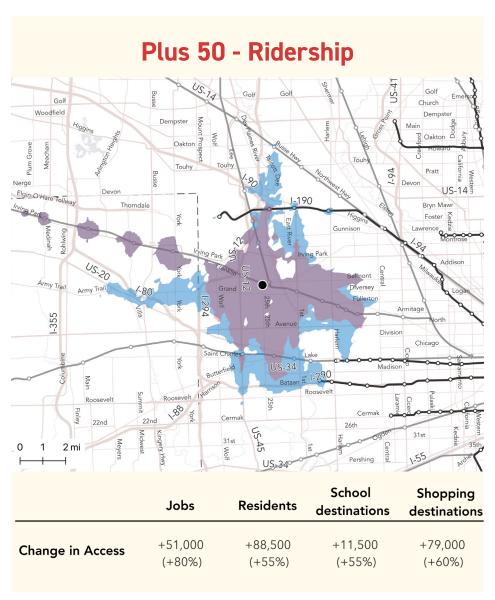
38 - Franklin Park - Downtown

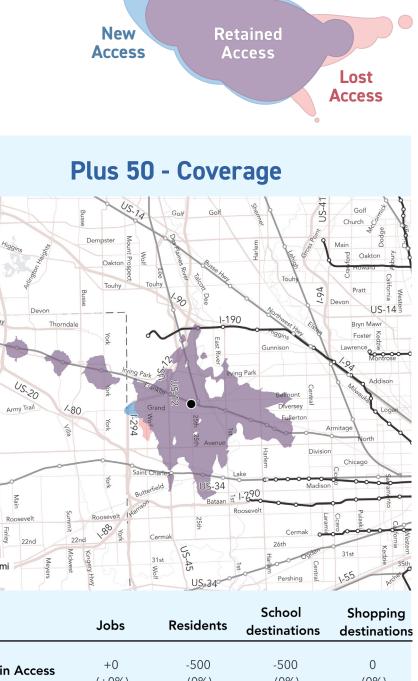
On a weekday in the daytime, how far could I go in 60 minutes by transit and walking, depending on the network concept, compared to where I can go now?

Starting location: Cook County

Franklin Ave & Rose St, Franklin Park, IL







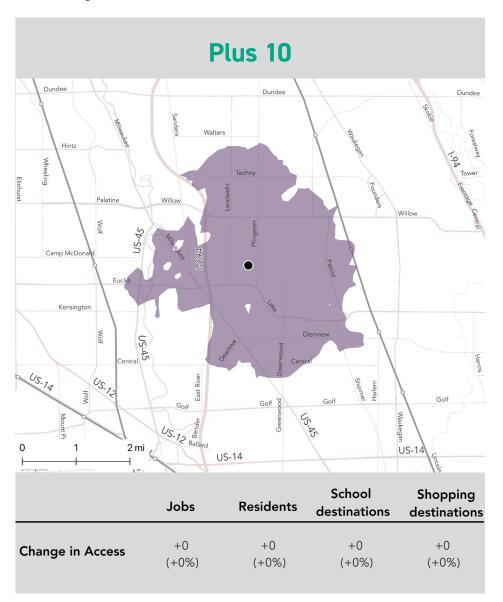
	Jobs	Residents	destinations	Shopping destination
Change in Access	+0 (+0%)	-500 (0%)	-500 (0%)	0 (0%)

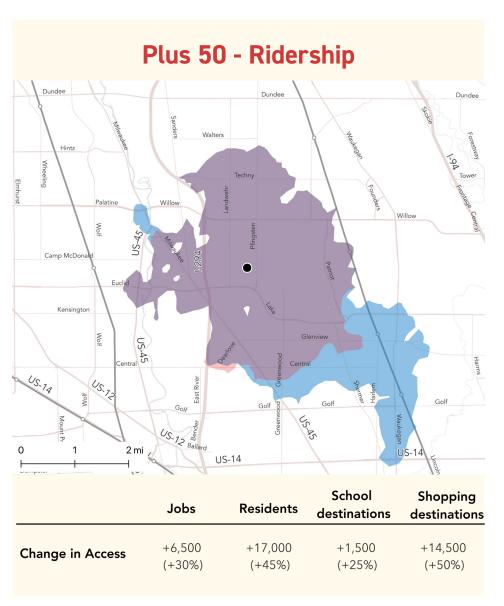
39 - Glenbrook Hospital

On a weekday in the daytime, how far could I go in 60 minutes by transit and walking, depending on the network concept, compared to where I can go now?

Starting location: Cook County

2100 Pfingsten Rd, Glenview, IL







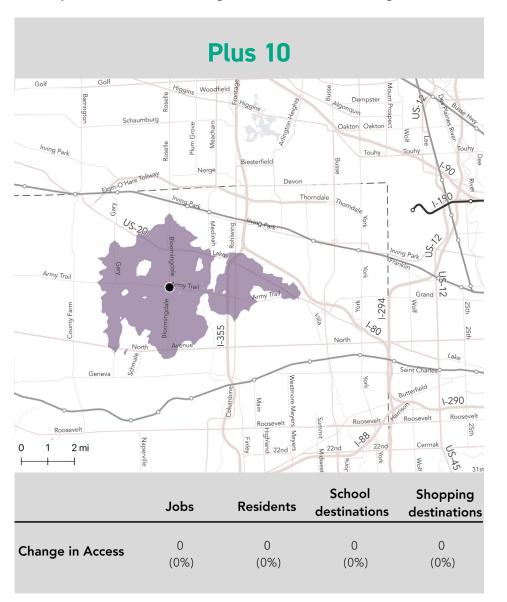
	Jobs	Residents	School destinations	Shopping destinations
Change in Access	+500 (+5%)	+3,500 (+10%)	+500 (+10%)	+1,500 (+5%)

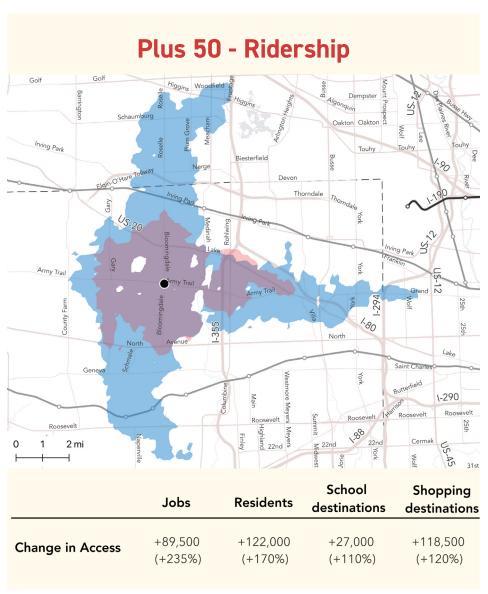
40 - Glendale Heights - Army Trail & Bloomingdale

On a weekday in the daytime, how far could I go in 60 minutes by transit and walking, depending on the network concept, compared to where I can go now?

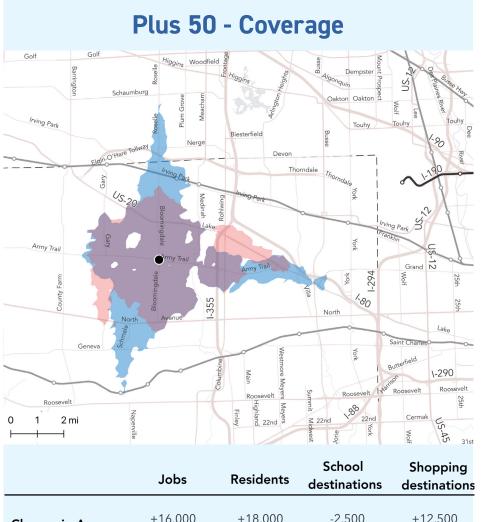
Starting location: DuPage County

E Army Trail Rd & Bloomingdale Rd, Glendale Heights, IL









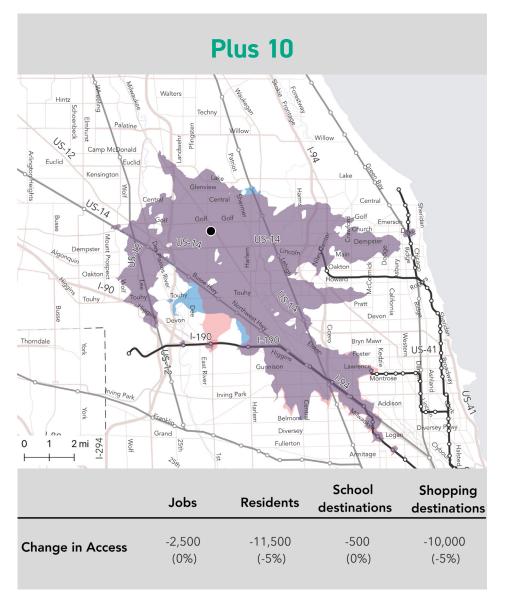
	Jobs	Residents	destinations	destination
Change in Access	+16,000 (+40%)	+18,000 (+25%)	-2,500 (-10%)	+12,500 (+15%)

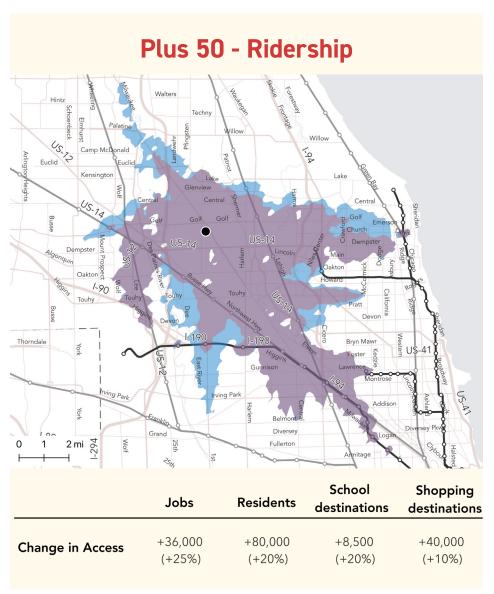
41 - Golf Mill Center

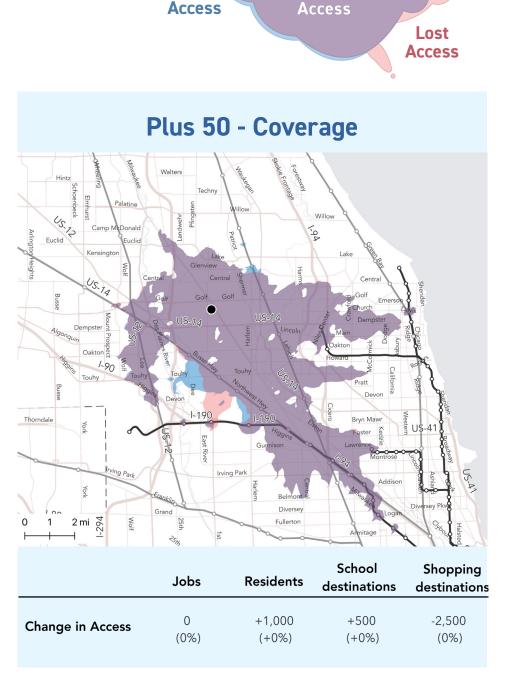
On a weekday in the daytime, how far could I go in 60 minutes by transit and walking, depending on the network concept, compared to where I can go now?

Starting location: Cook County

239 Golf Mill Center, Niles, IL







New

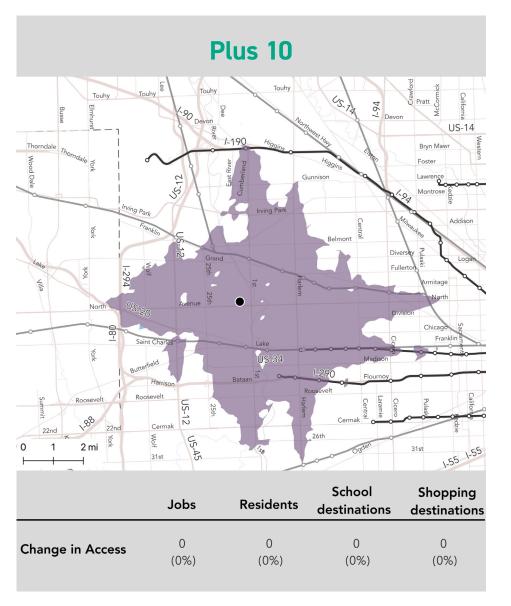
Retained

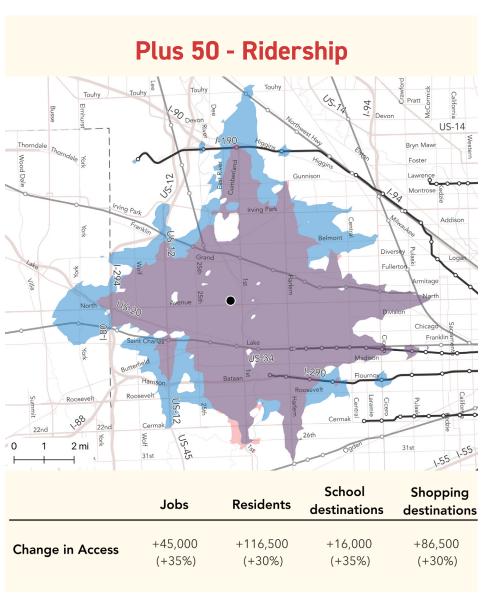
42 - Gottlieb Memorial Hospital

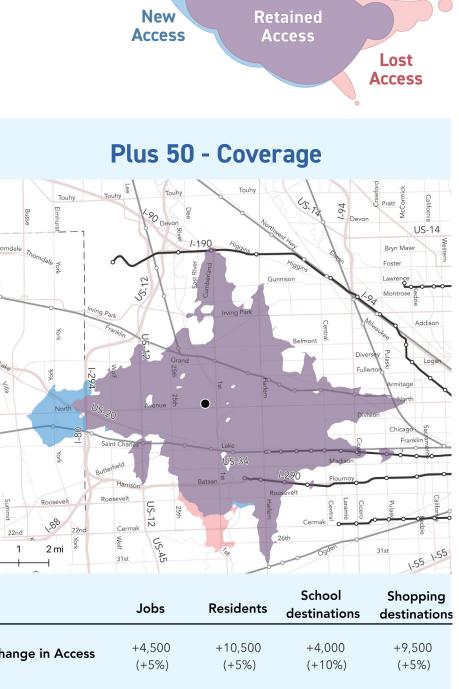
On a weekday in the daytime, how far could I go in 60 minutes by transit and walking, depending on the network concept, compared to where I can go now?

Starting location: Cook County

701 W North Ave, Melrose Park, IL







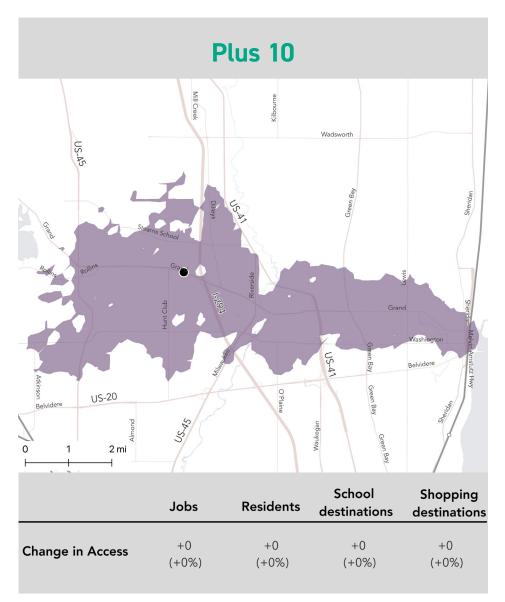
Change in Access

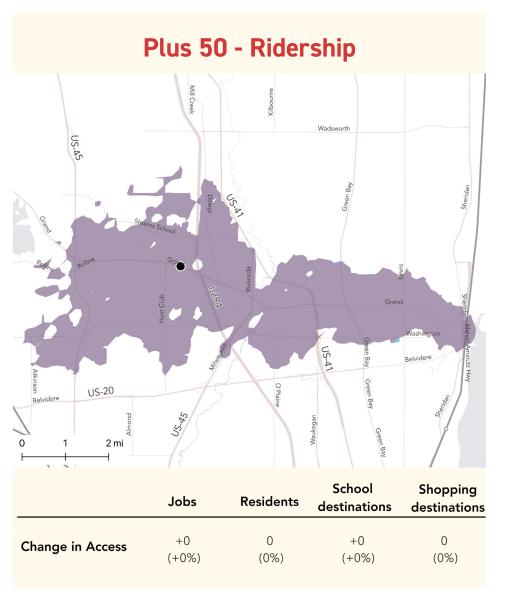
43 - Gurnee Mills

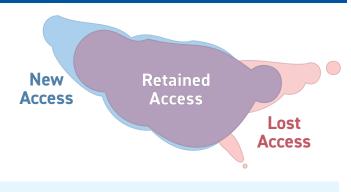
On a weekday in the daytime, how far could I go in 60 minutes by transit and walking, depending on the network concept, compared to where I can go now?

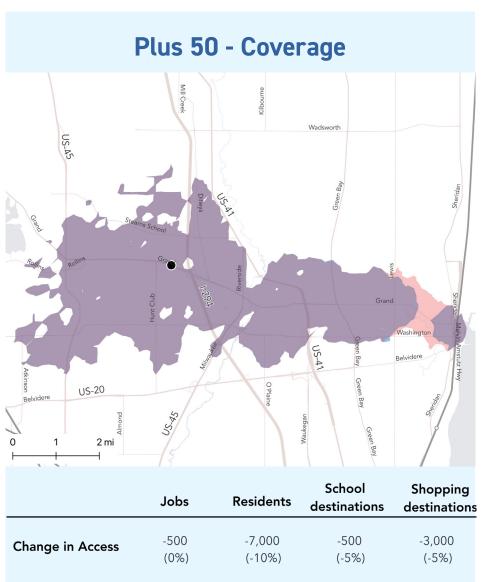
Starting location: Lake County

6170 W Grand Ave, Gurnee, IL







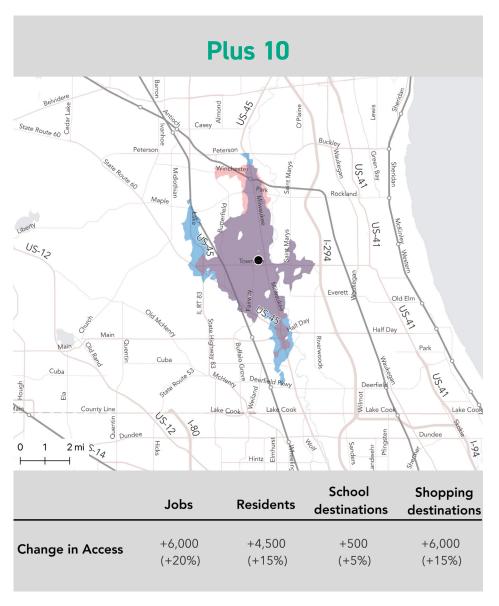


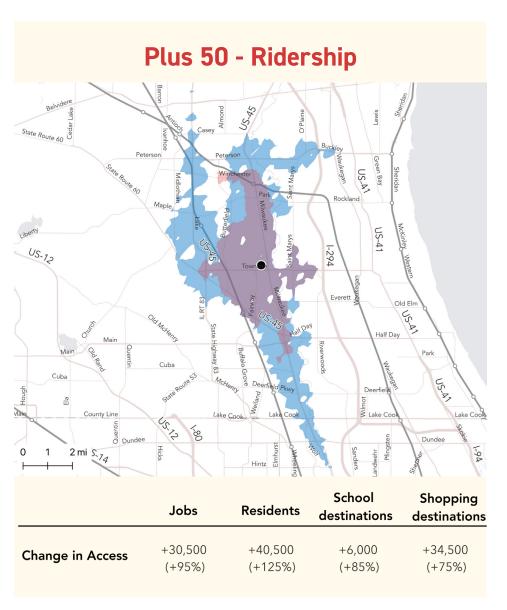
44 - Hawthorn Mall

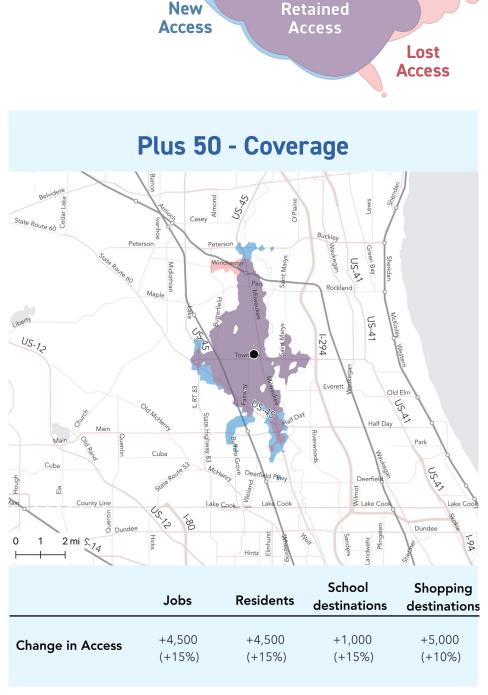
On a weekday in the daytime, how far could I go in 60 minutes by transit and walking, depending on the network concept, compared to where I can go now?

Starting location: Lake County

122 Hawthorn Center, Vernon Hills, IL





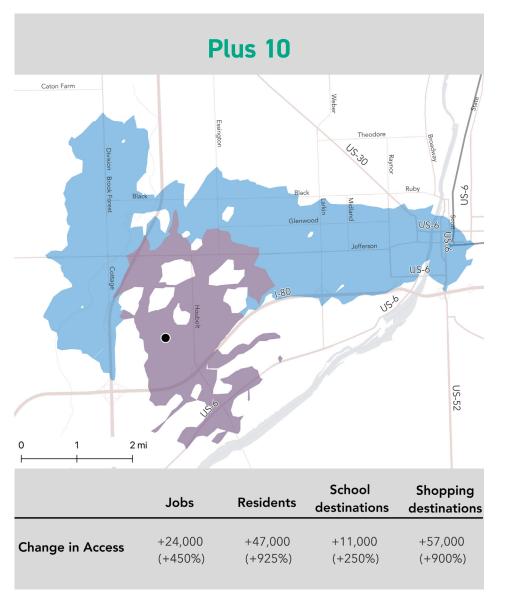


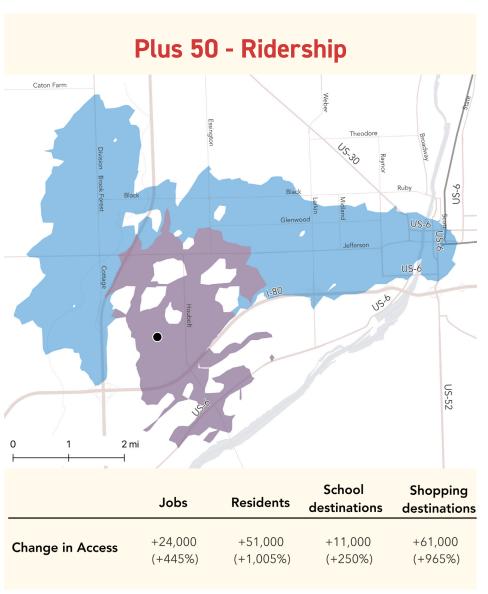
45 - Joliet Junior College

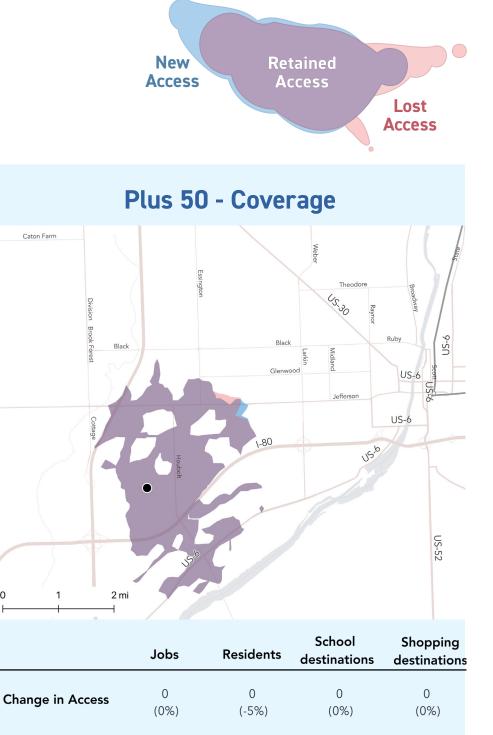
On a weekday in the daytime, how far could I go in 60 minutes by transit and walking, depending on the network concept, compared to where I can go now?

Starting location: Will County

1215 Houbolt Rd, Joliet, IL





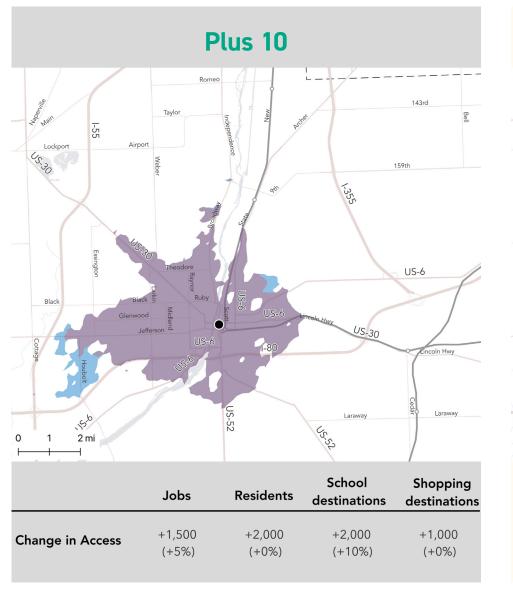


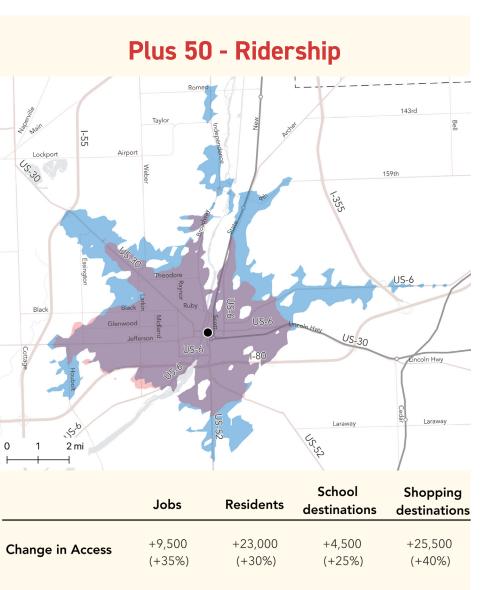
46 - Joliet Public Library

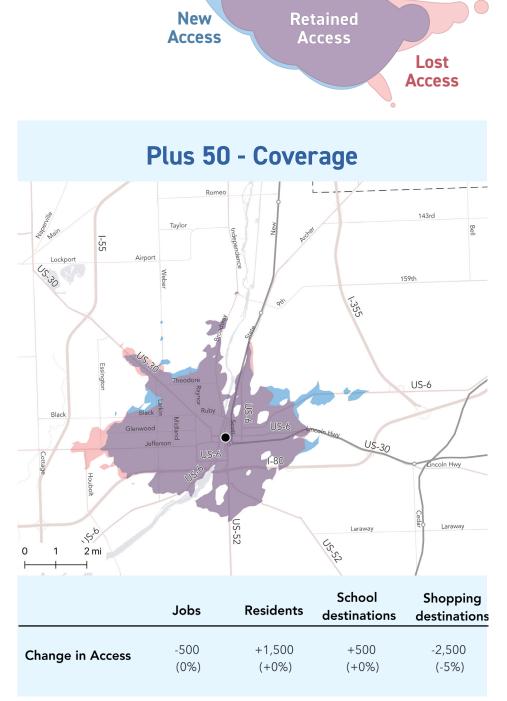
On a weekday in the daytime, how far could I go in 60 minutes by transit and walking, depending on the network concept, compared to where I can go now?

Starting location: Will County

150 N Ottawa St, Joliet, IL





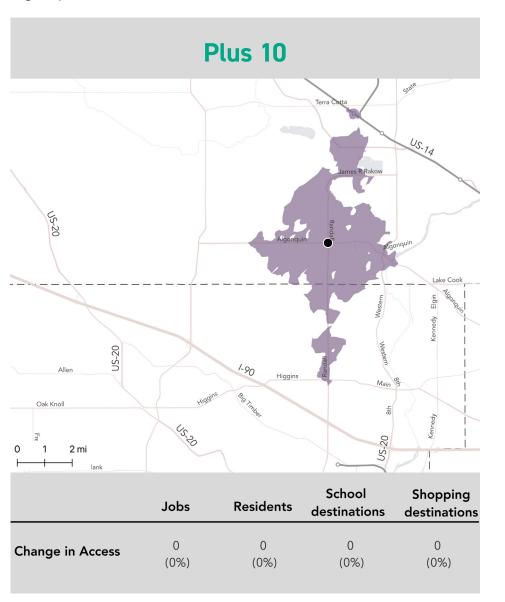


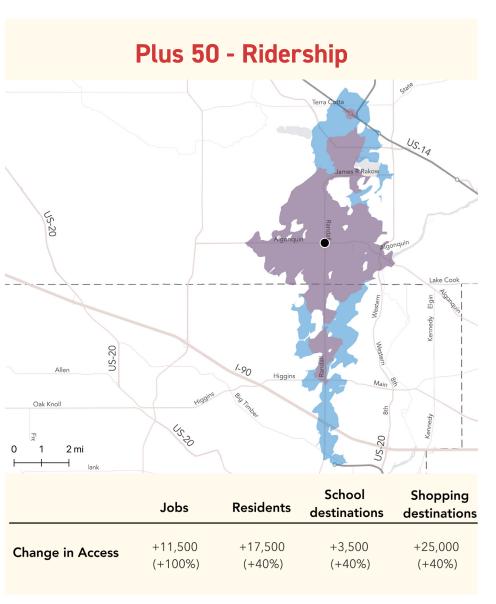
47 - Lake In The Hills - Algonquin & Randall

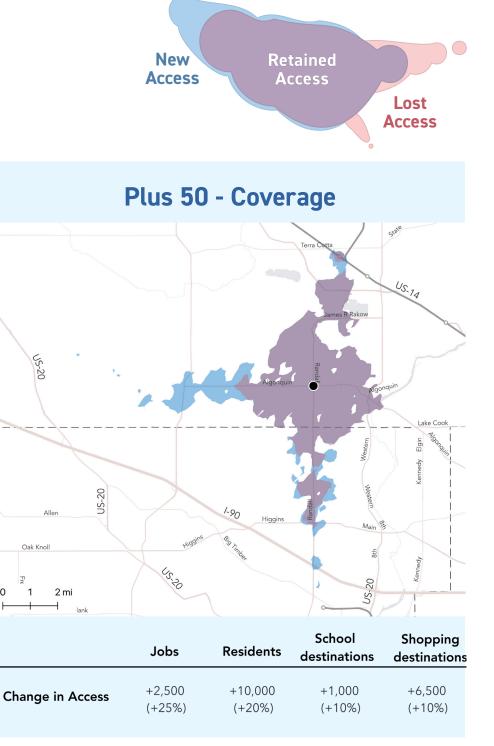
On a weekday in the daytime, how far could I go in 60 minutes by transit and walking, depending on the network concept, compared to where I can go now?

Starting location: McHenry County

Algonquin Rd & Randall Rd, Lake in The Hills, IL





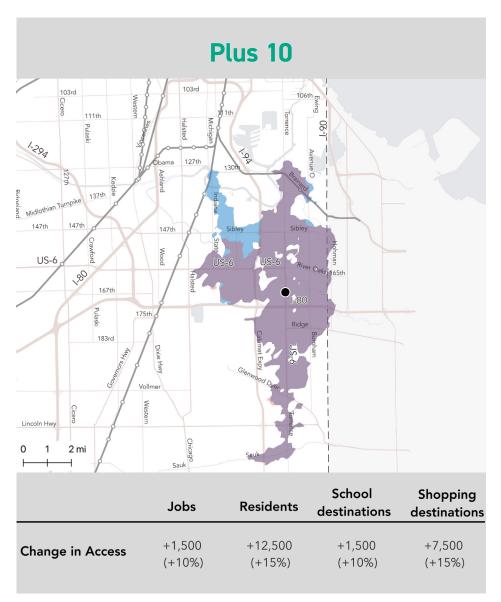


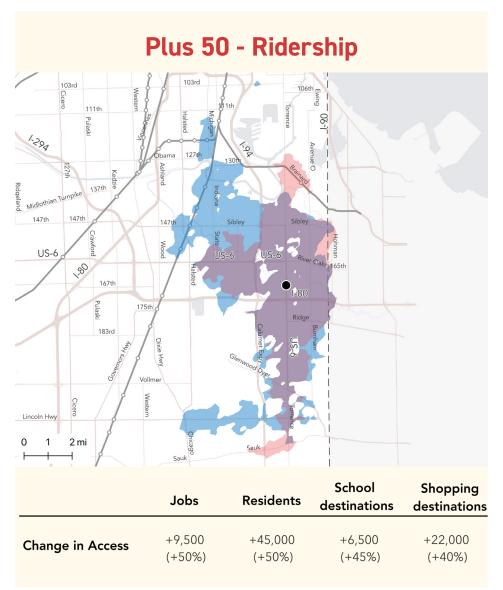
48 - Lansing - Torrence & 170th

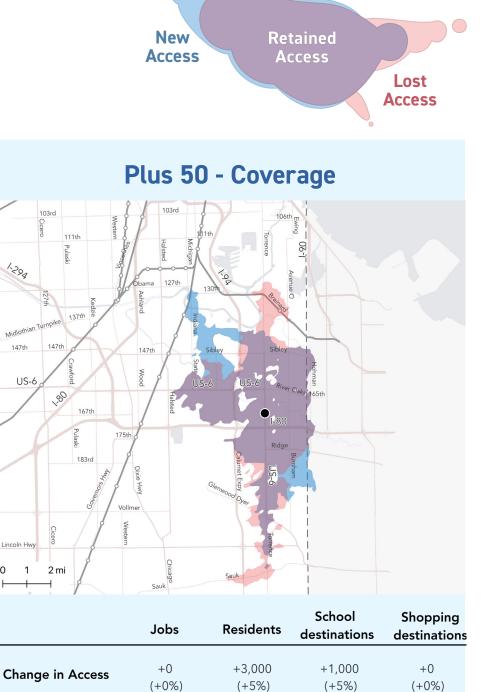
On a weekday in the daytime, how far could I go in 60 minutes by transit and walking, depending on the network concept, compared to where I can go now?

Starting location: Cook County

Torrence Ave & 170th St, Torrence, IL







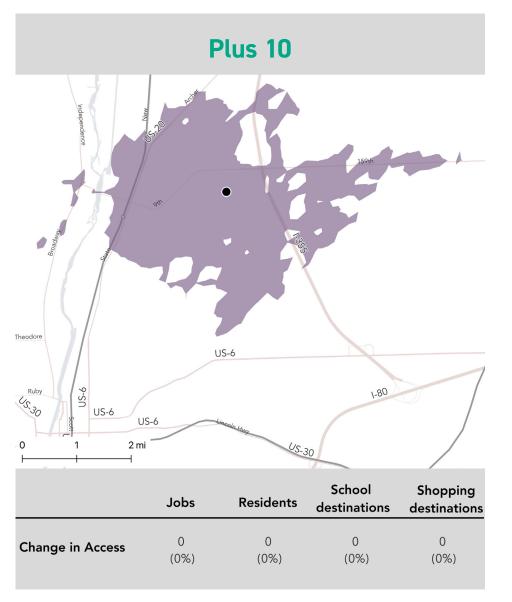


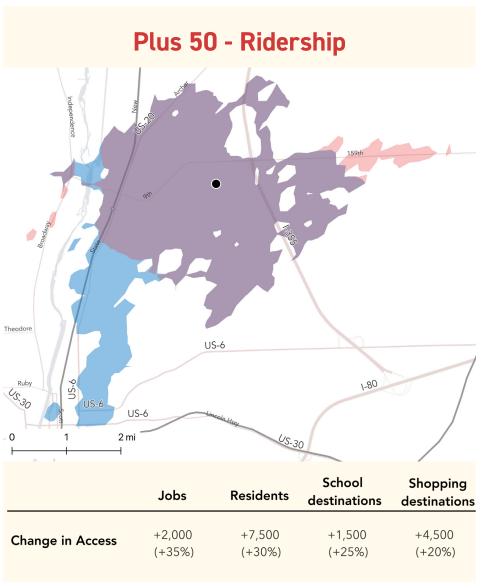
49 - Lockport - Walmart

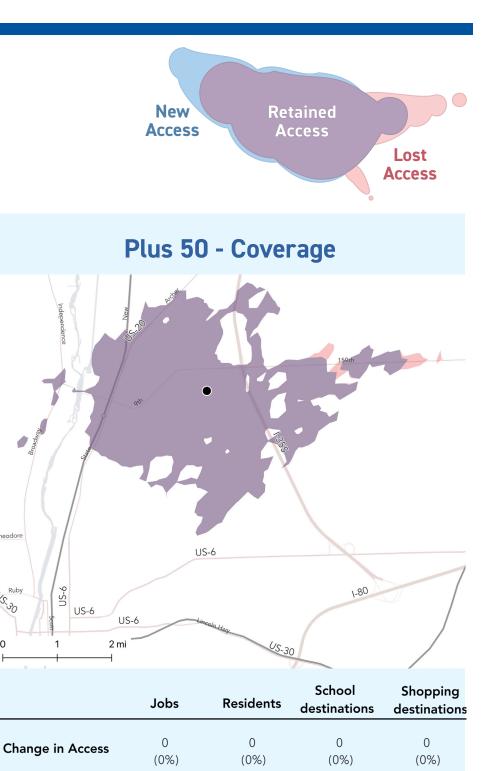
On a weekday in the daytime, how far could I go in 60 minutes by transit and walking, depending on the network concept, compared to where I can go now?

Starting location: Will County

16241 Farrell Rd, Lockport, IL





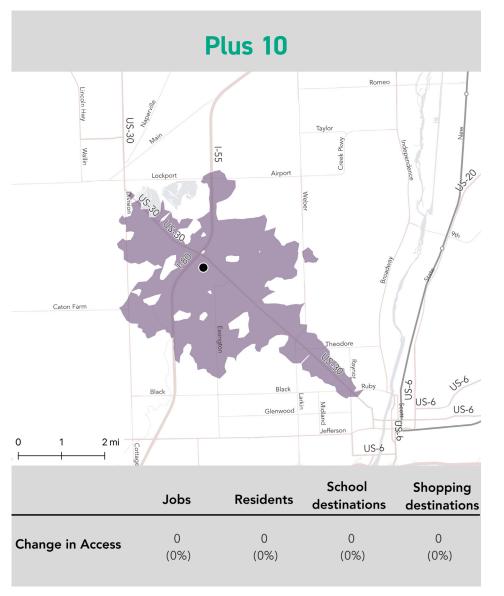


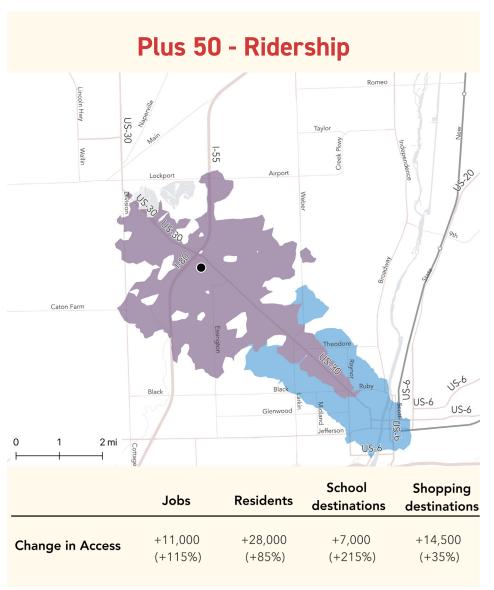
50 - Louis Joliet Mall

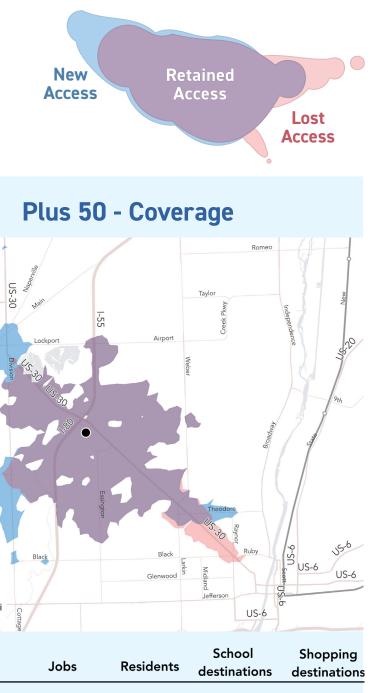
On a weekday in the daytime, how far could I go in 60 minutes by transit and walking, depending on the network concept, compared to where I can go now?

Starting location: Will County

3440 Mall Loop Rd, Joliet, IL







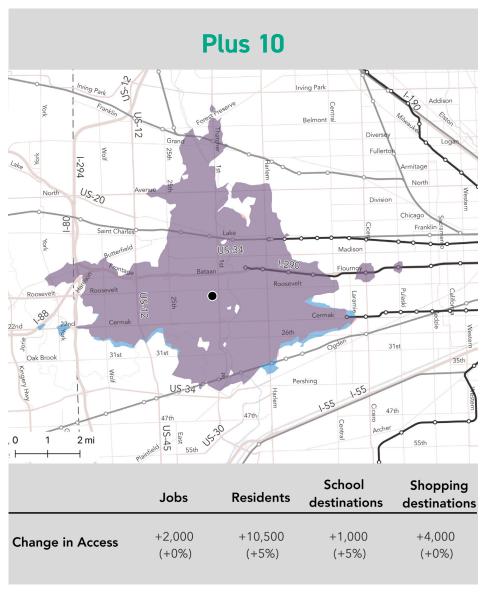
	Jobs	Residents	destinations	destination
Change in Access	+2,500 (+25%)	+3,000 (+10%)	+500 (+10%)	+4,000 (+10%)

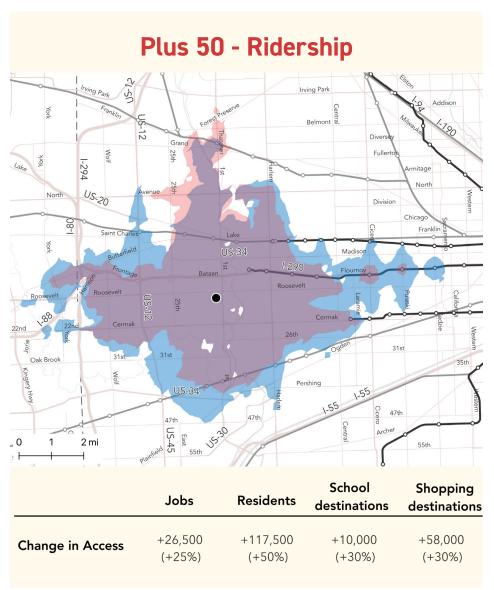
51 - Loyola Hospital / Hines VA

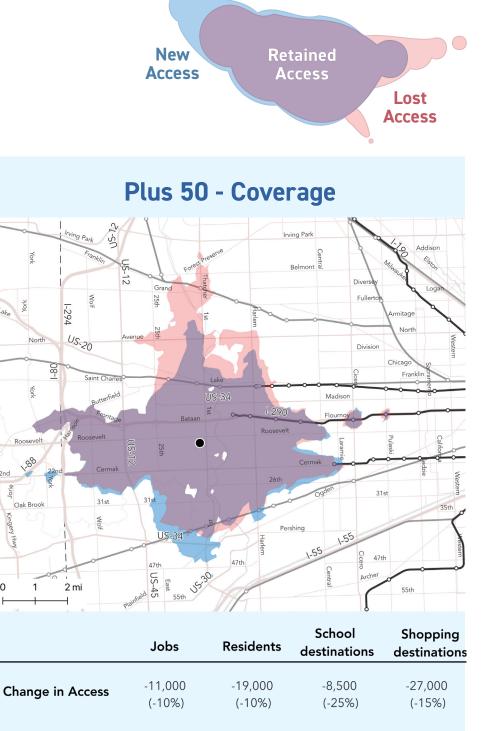
On a weekday in the daytime, how far could I go in 60 minutes by transit and walking, depending on the network concept, compared to where I can go now?

Starting location: Cook County

5th Ave & Stritch 13 Dr, Hines, IL





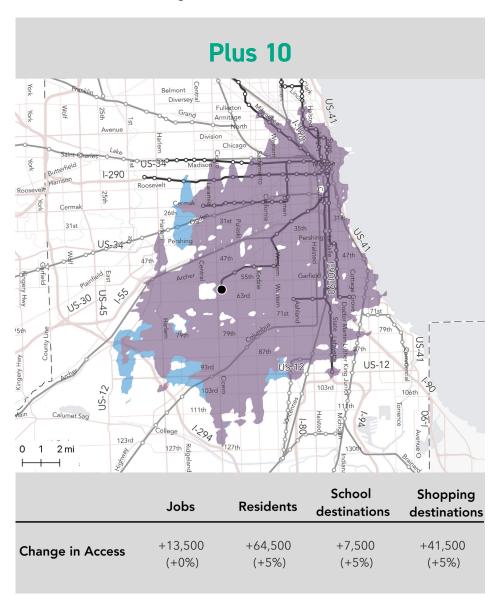


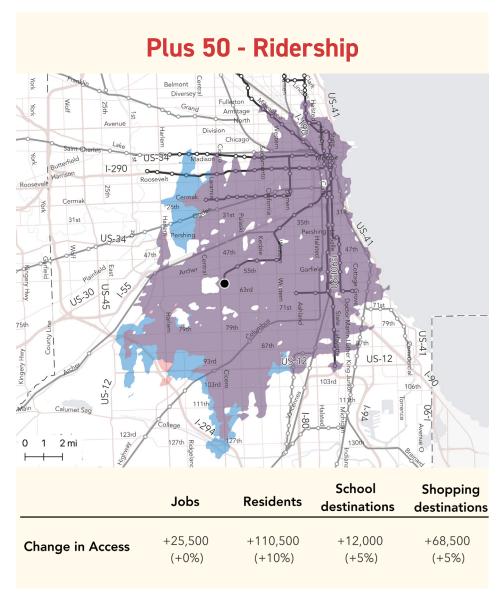
52 - Midway Airport - CTA & Pace

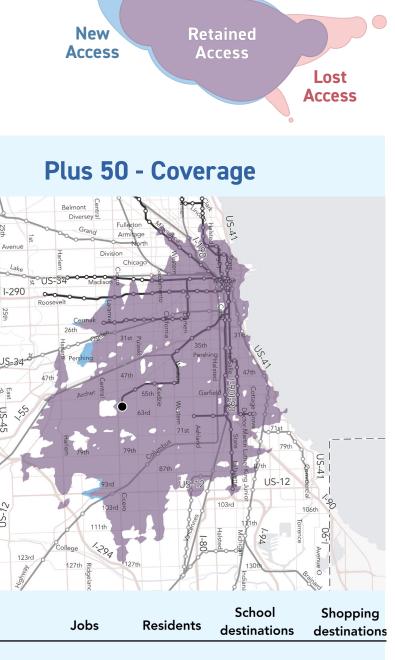
On a weekday in the daytime, how far could I go in 60 minutes by transit and walking, depending on the network concept, compared to where I can go now?

Starting location: Cook County

4612 W 59th St, Chicago, IL







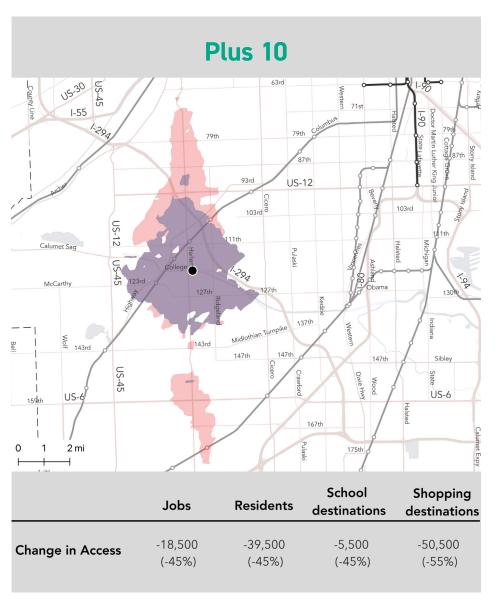
	Jobs	Residents	destinations	destination
Change in Access	+2,500 (+0%)	+11,500 (+0%)	+1,000 (+0%)	+6,500 (+0%)

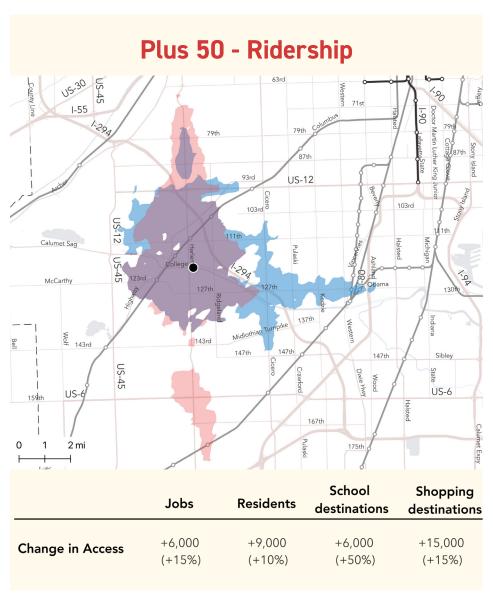
53 - Moraine Valley Community College

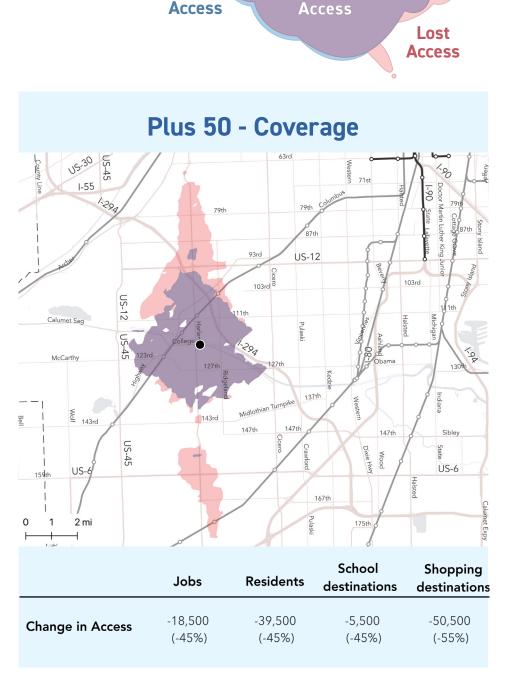
On a weekday in the daytime, how far could I go in 60 minutes by transit and walking, depending on the network concept, compared to where I can go now?

Starting location: Cook County

9000 College Parkway, Palos Hills, IL







New

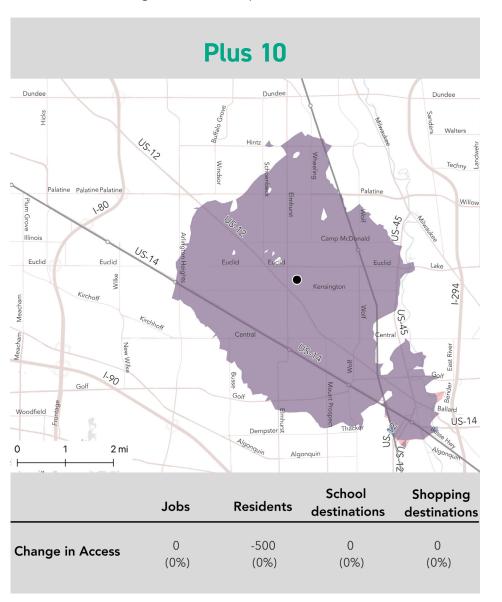
Retained

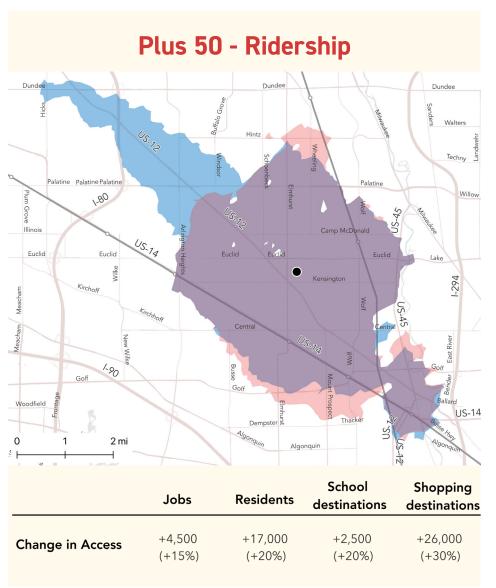
54 - Mt Prospect - Randhurst Village

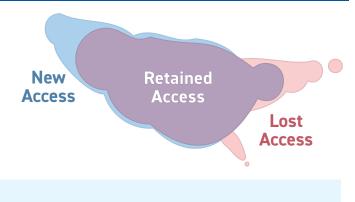
On a weekday in the daytime, how far could I go in 60 minutes by transit and walking, depending on the network concept, compared to where I can go now?

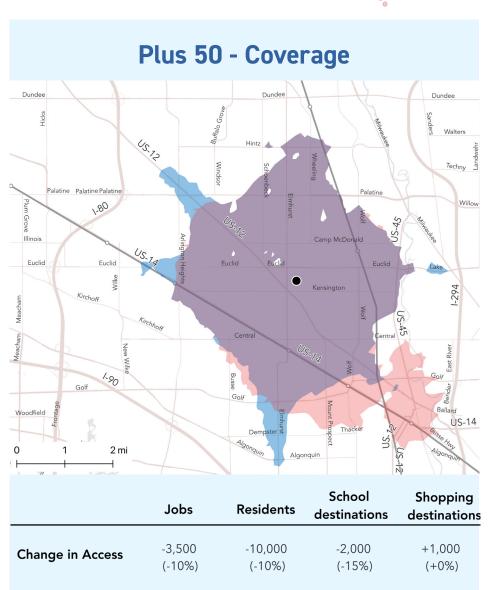
Starting location: Cook County

1 Randhurst Village Dr, Mt Prospect, IL









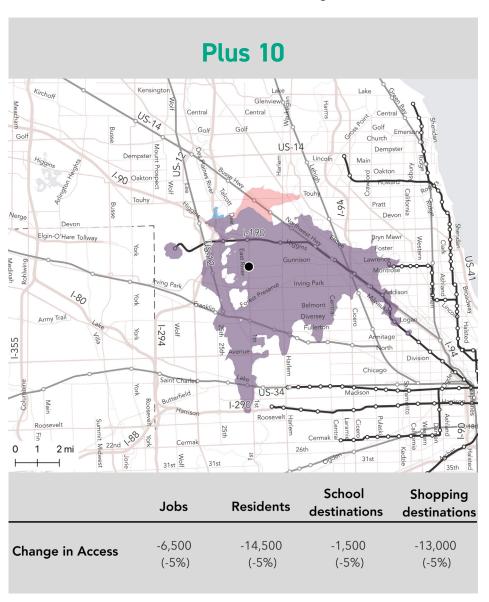
	Jobs	Residents	destinations	destinations
Change in Access	-3,500 (-10%)	-10,000 (-10%)	-2,000 (-15%)	+1,000 (+0%)

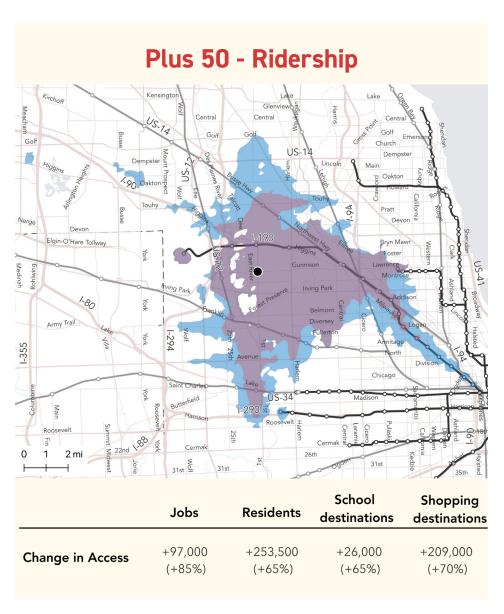
55 - Norridge - Cumberland & Lawrence

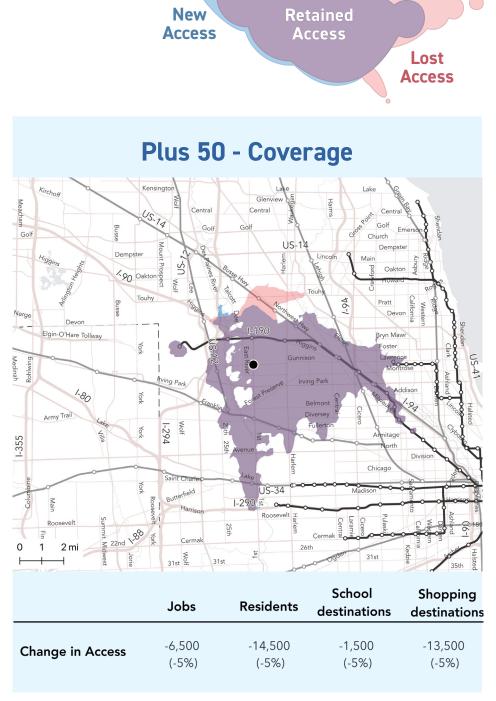
On a weekday in the daytime, how far could I go in 60 minutes by transit and walking, depending on the network concept, compared to where I can go now?

Starting location: Cook County

Cumberland Ave & Lawrence Ave, Norridge, IL





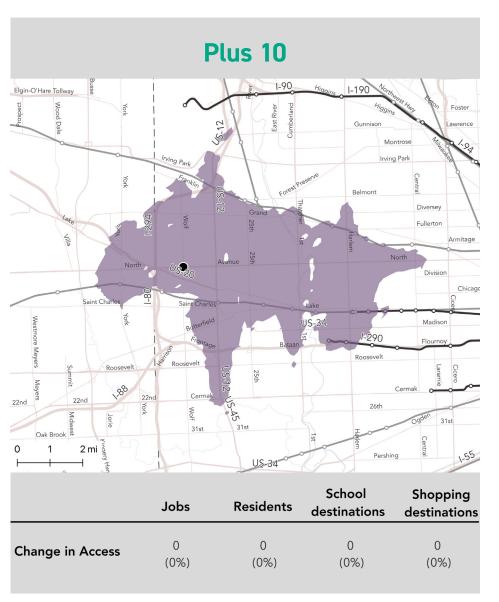


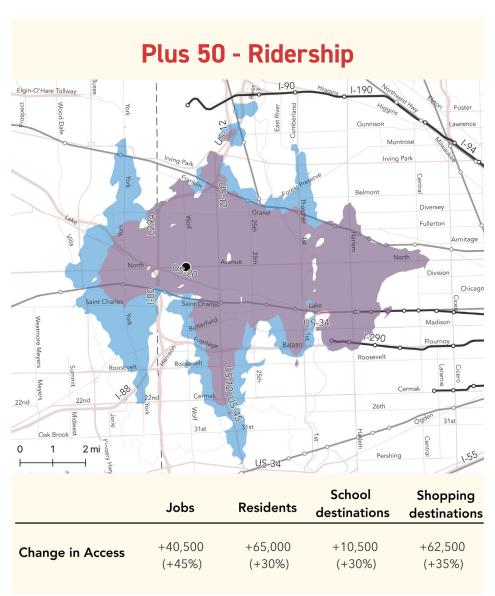
56 - Northlake - North & Wolf

On a weekday in the daytime, how far could I go in 60 minutes by transit and walking, depending on the network concept, compared to where I can go now?

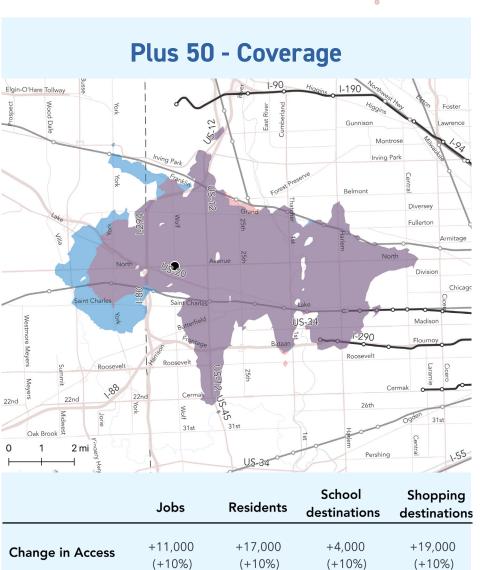
Starting location: Cook County

North Ave & Wolf Rd, Northlake, IL







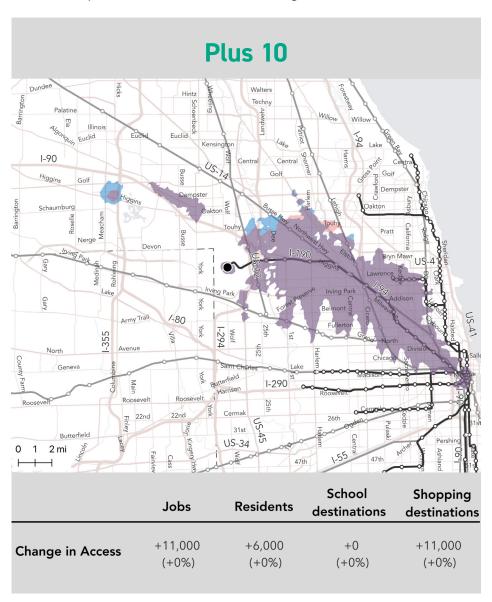


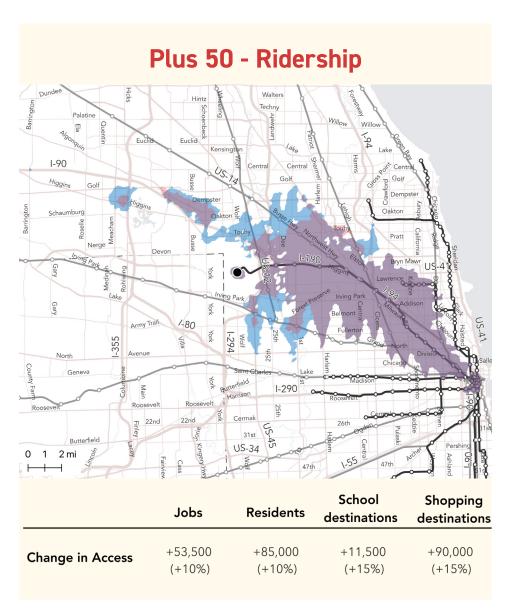
57 - O'Hare Airport - CTA Blue Line

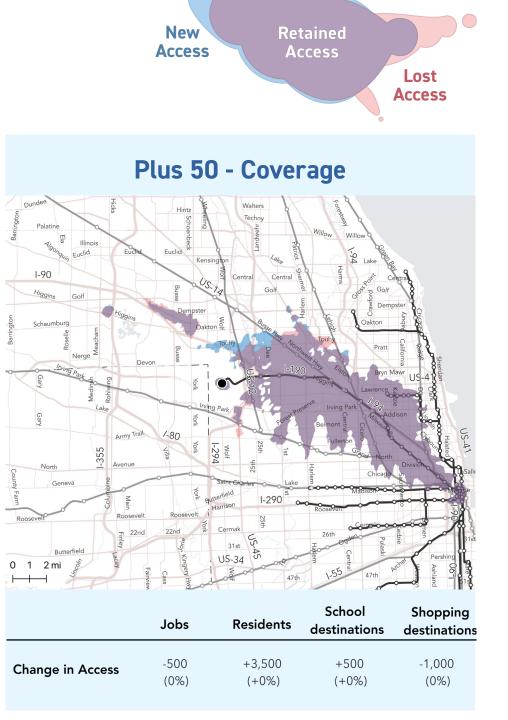
On a weekday in the daytime, how far could I go in 60 minutes by transit and walking, depending on the network concept, compared to where I can go now?

Starting location: Cook County

O'Hare Airport - CTA Blue Line, Chicago, IL





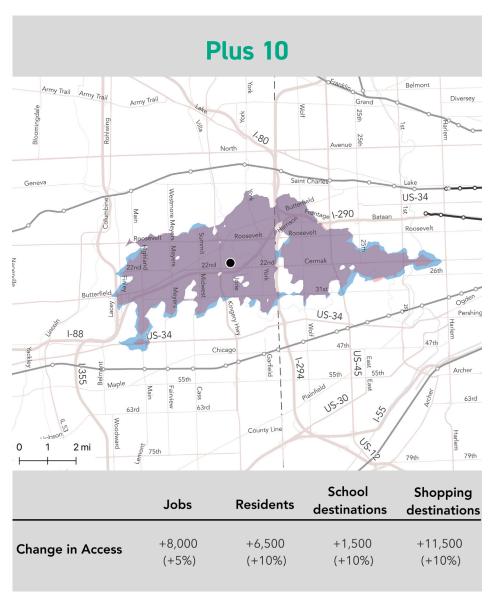


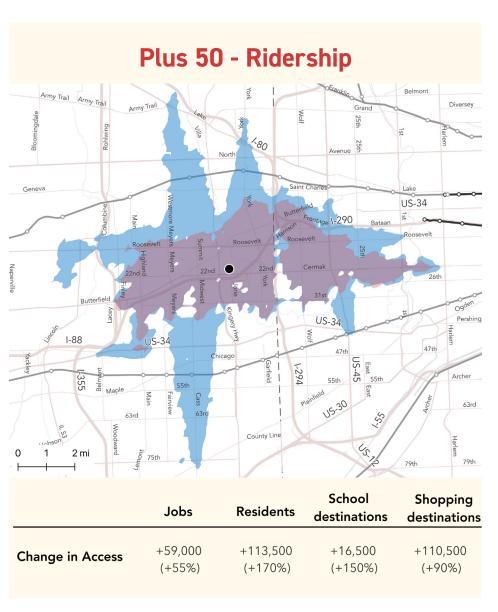
58 - Oak Brook Center

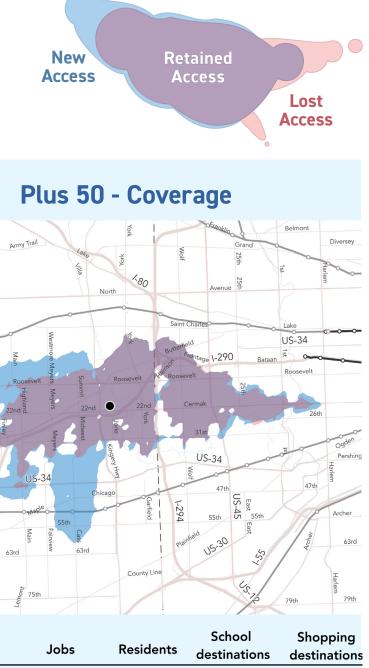
On a weekday in the daytime, how far could I go in 60 minutes by transit and walking, depending on the network concept, compared to where I can go now?

Starting location: DuPage County

100 Oak Brook Center, Oak Brook IL







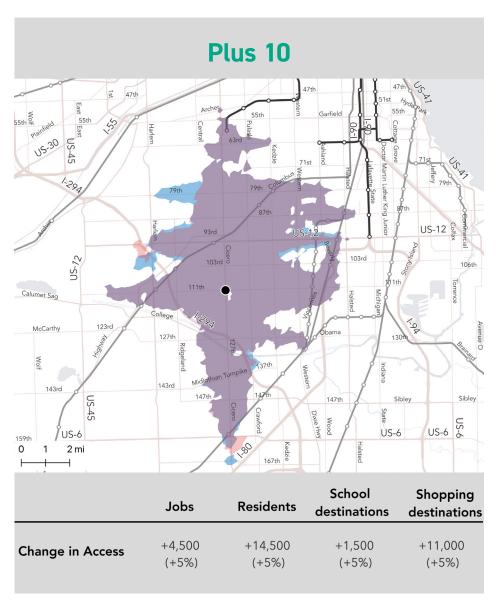
	Jobs	Residents	destinations	destination
Change in Access	+29,500 (+30%)	+49,000 (+75%)	+10,500 (+95%)	+52,000 (+45%)

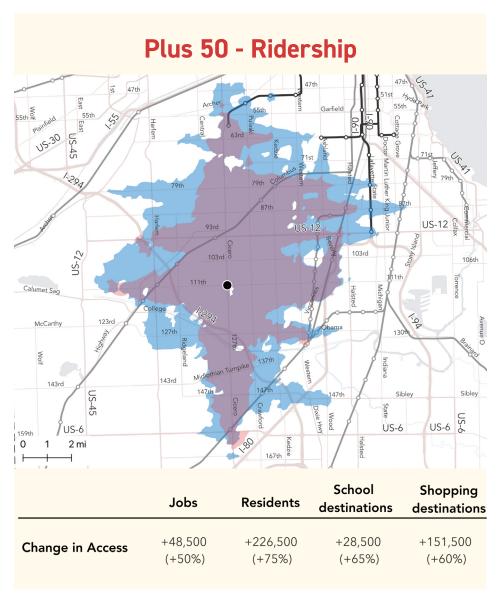
59 - Oak Lawn - 111th & Cicero

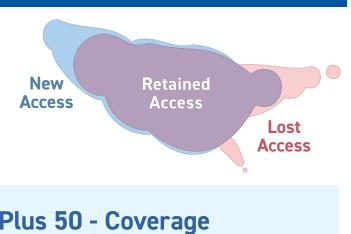
On a weekday in the daytime, how far could I go in 60 minutes by transit and walking, depending on the network concept, compared to where I can go now?

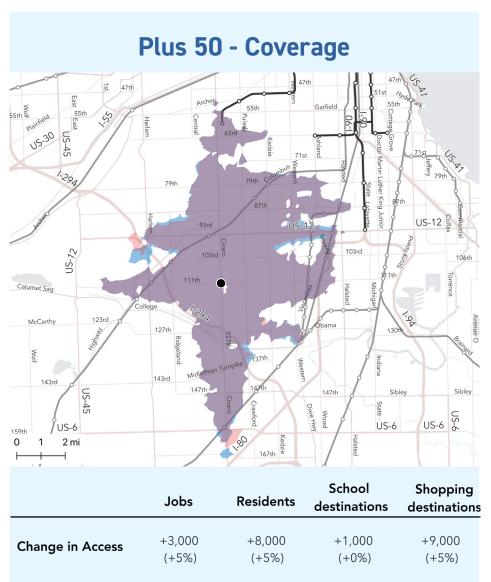
Starting location: Cook County

Cicero Ave & W 111th St, Oak Lawn, IL







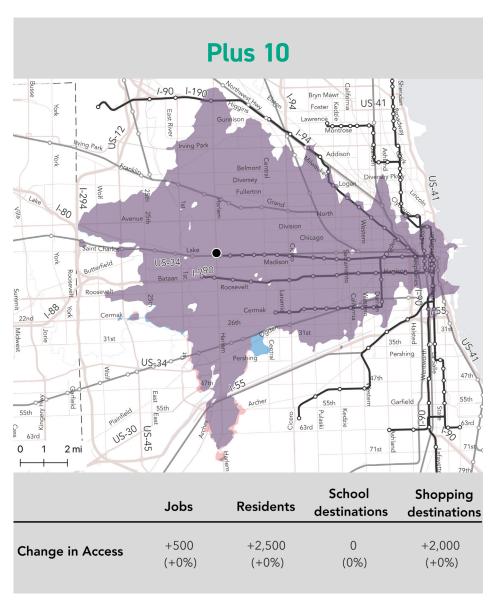


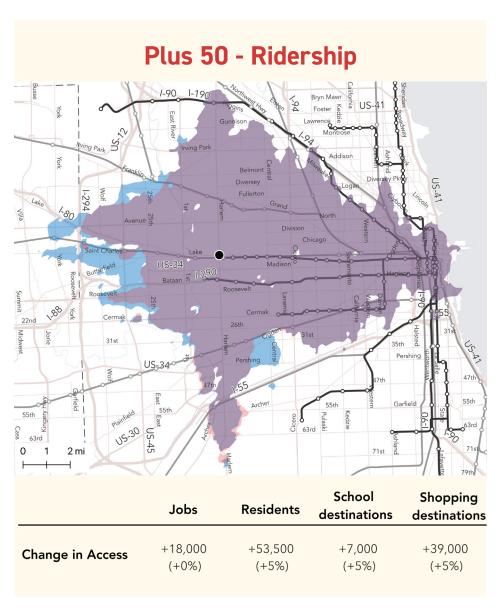
60 - Oak Park - Harlem/Lake

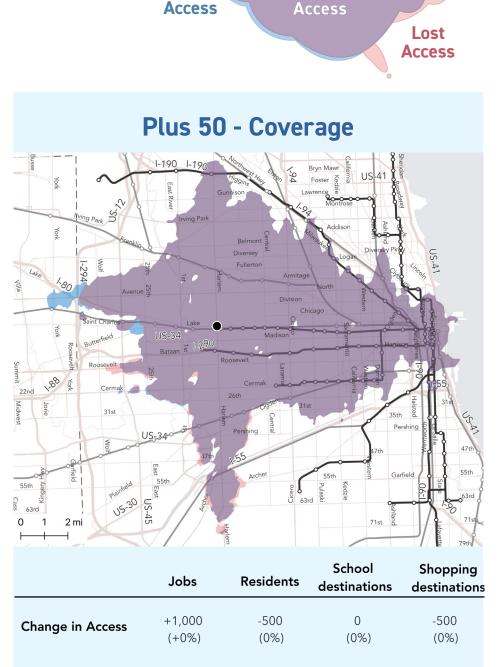
On a weekday in the daytime, how far could I go in 60 minutes by transit and walking, depending on the network concept, compared to where I can go now?

Starting location: Cook County

Lake St & Harlem Ave, Oak Park, IL







New

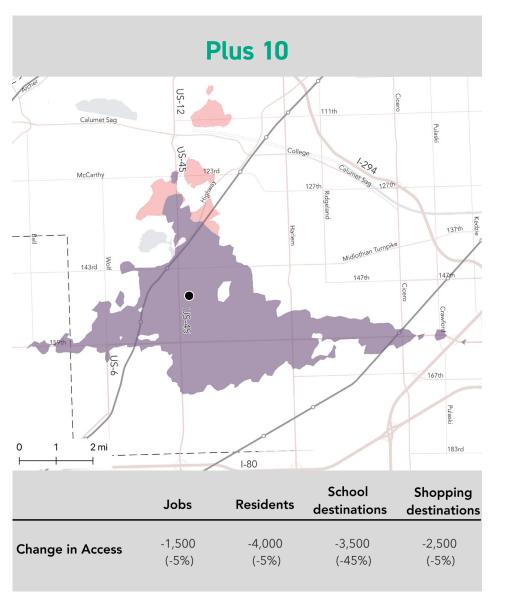
Retained

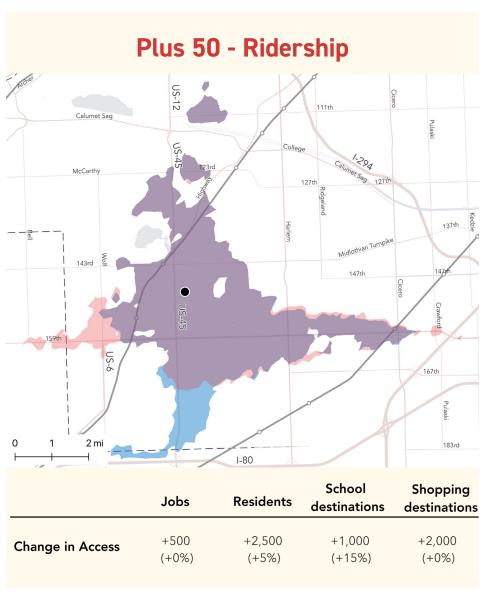
61 - Orland Square

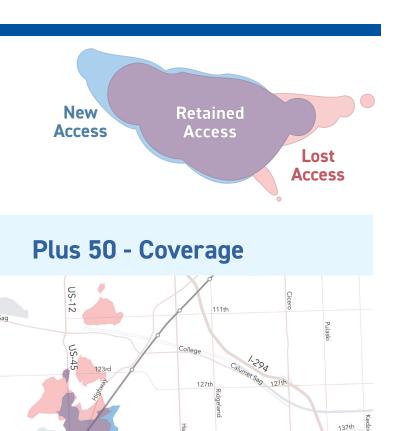
On a weekday in the daytime, how far could I go in 60 minutes by transit and walking, depending on the network concept, compared to where I can go now?

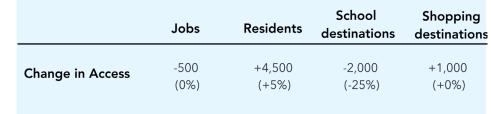
Starting location: Cook County

288 Orland Square Dr, Orland Park, IL







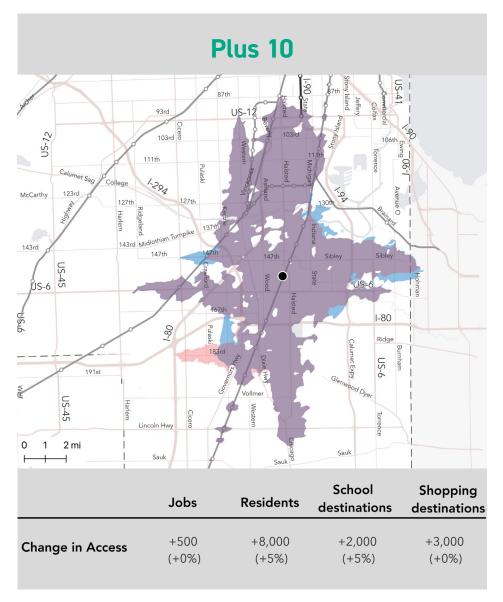


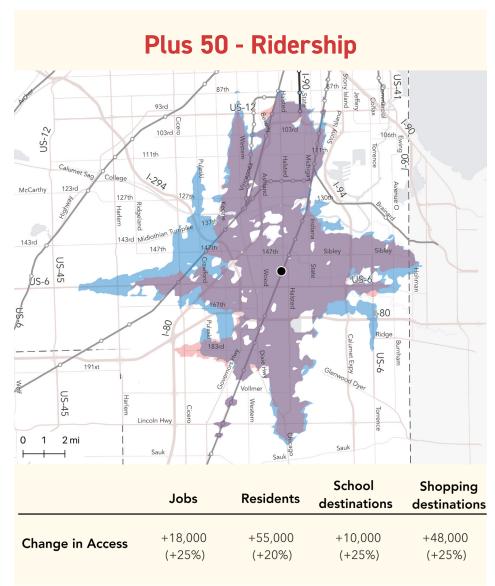
62 - Pace Harvey Transportation Center

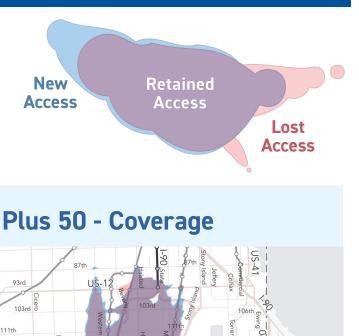
On a weekday in the daytime, how far could I go in 60 minutes by transit and walking, depending on the network concept, compared to where I can go now?

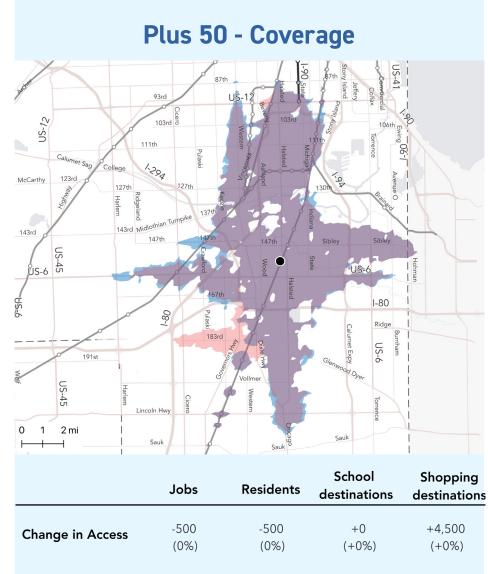
Starting location: Cook County

Main St & 153rd St, Harvey, IL







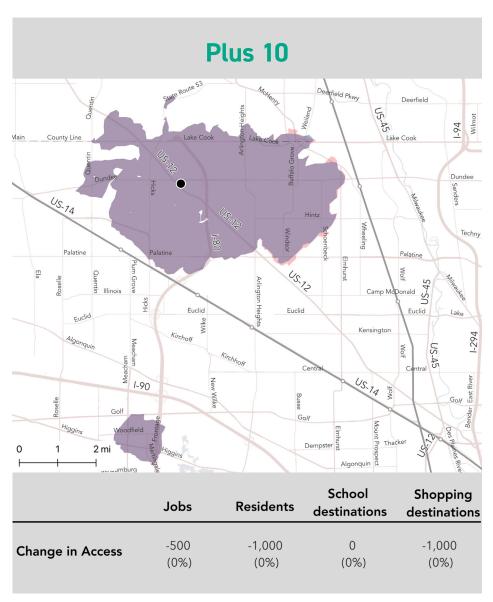


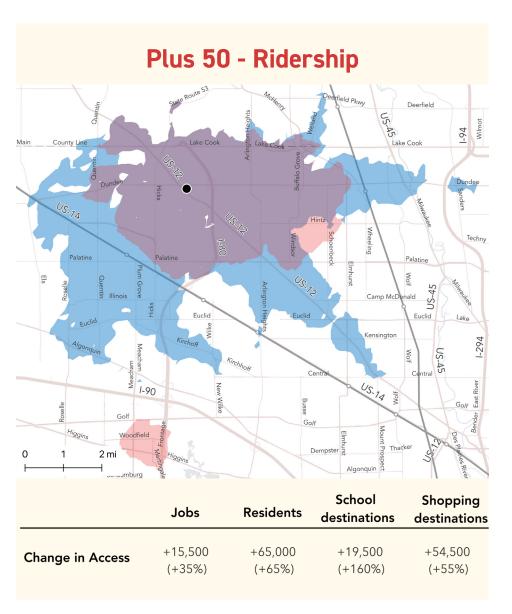
63 - Palatine - Walmart

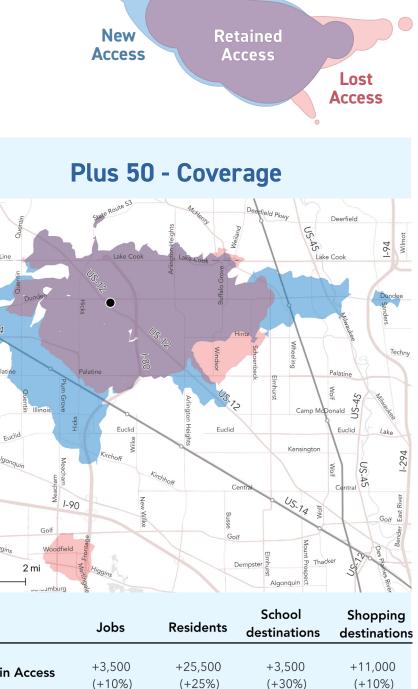
On a weekday in the daytime, how far could I go in 60 minutes by transit and walking, depending on the network concept, compared to where I can go now?

Starting location: Cook County

1555 N Rand Rd, Palatine, IL







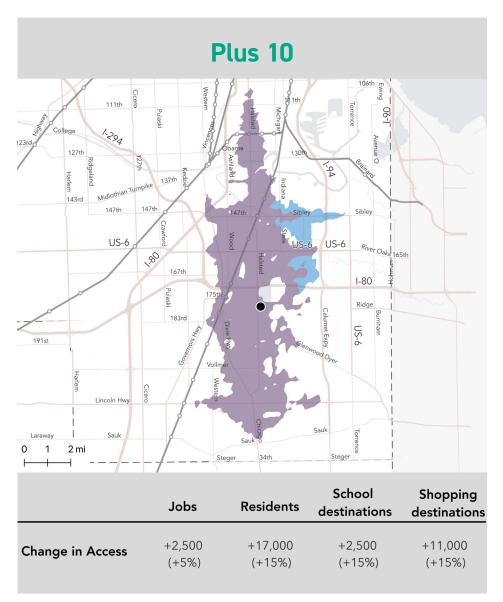
	Jobs	Residents	destinations	destination
Change in Access	+3,500 (+10%)	+25,500 (+25%)	+3,500 (+30%)	+11,000 (+10%)

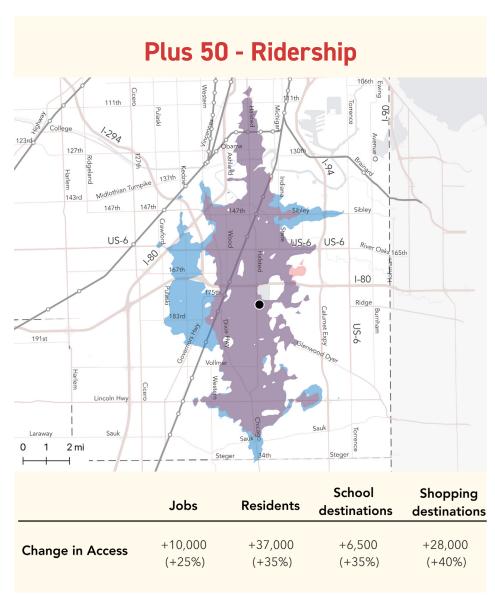
64 - Park Place Plaza

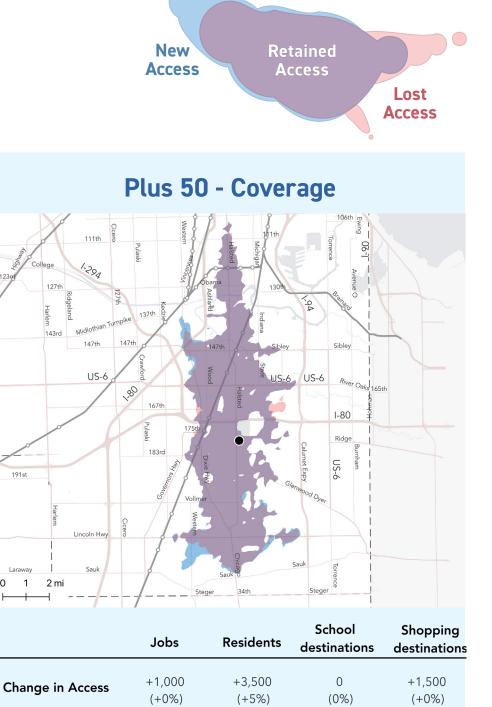
On a weekday in the daytime, how far could I go in 60 minutes by transit and walking, depending on the network concept, compared to where I can go now?

Starting location: Cook County

17759 S Halsted Ave, Homewood, IL





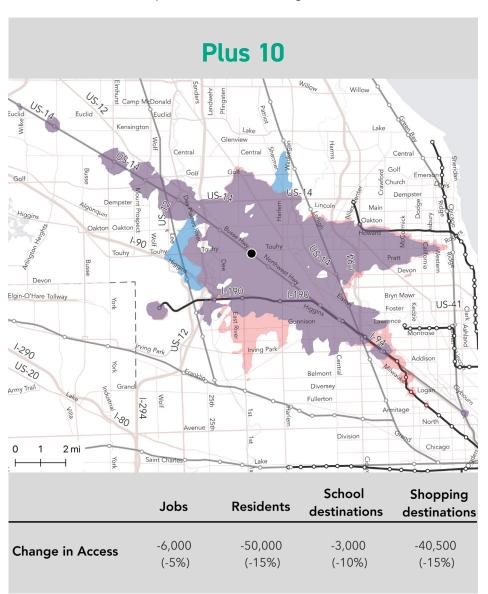


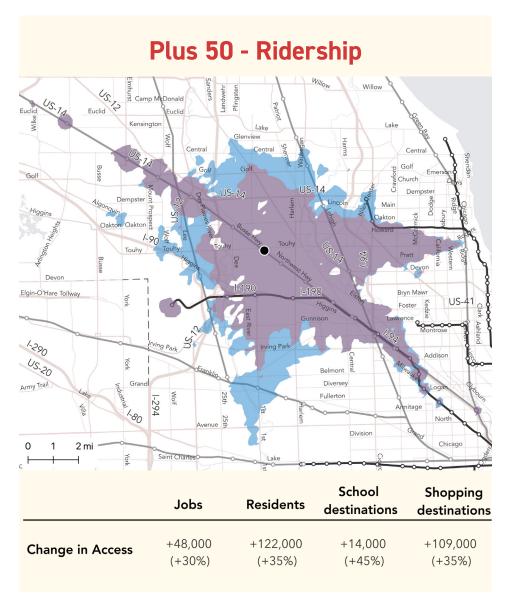
65 - Park Ridge - Downtown

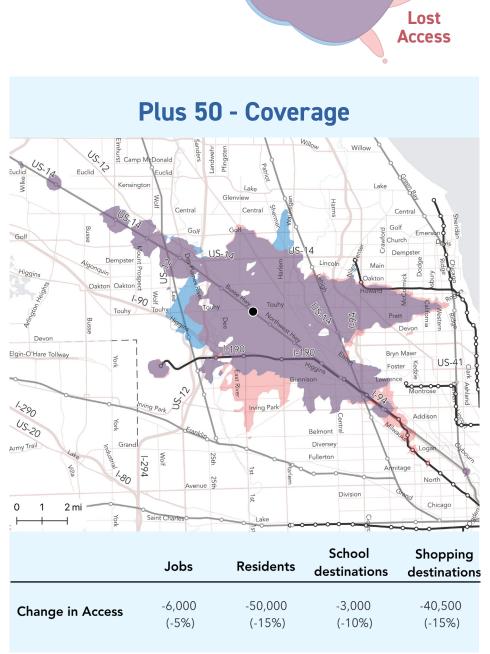
On a weekday in the daytime, how far could I go in 60 minutes by transit and walking, depending on the network concept, compared to where I can go now?

Starting location: Cook County

Summit Ave & Prospect Ave, Park Ridge, IL







New

Access

Retained

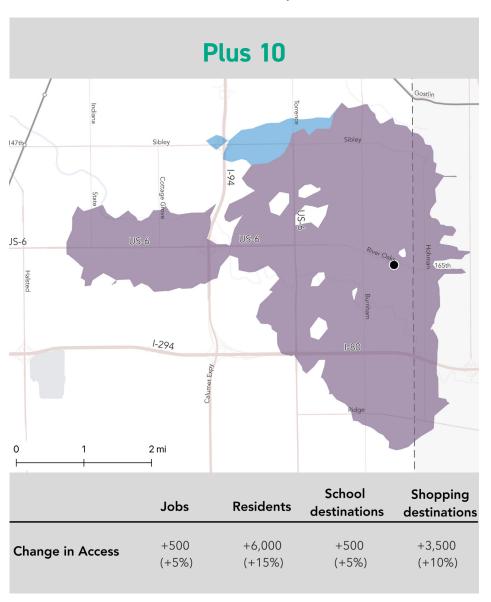
Access

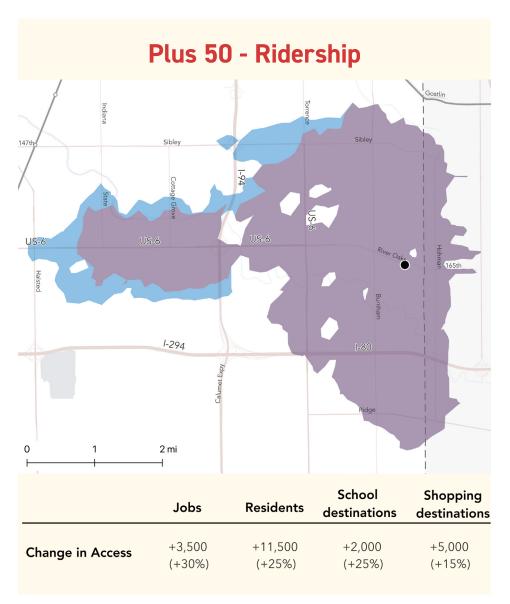
66 - River Oaks Center

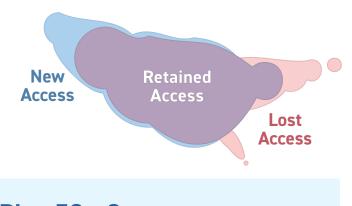
On a weekday in the daytime, how far could I go in 60 minutes by transit and walking, depending on the network concept, compared to where I can go now?

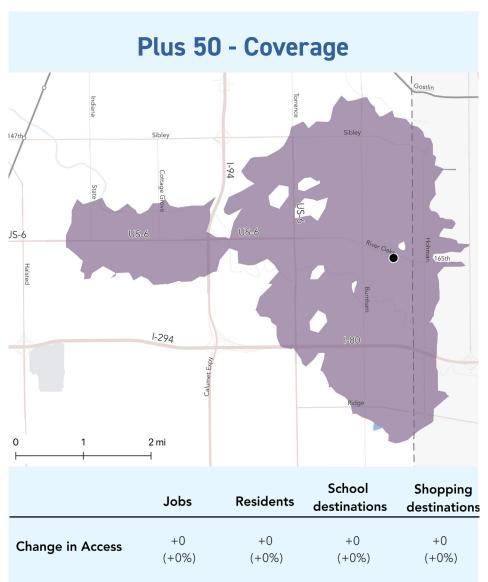
Starting location: Cook County

96 River Oaks Center Dr, Calumet City, IL







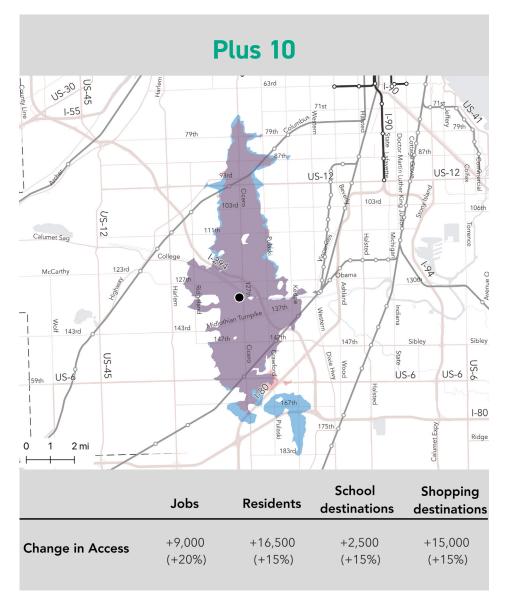


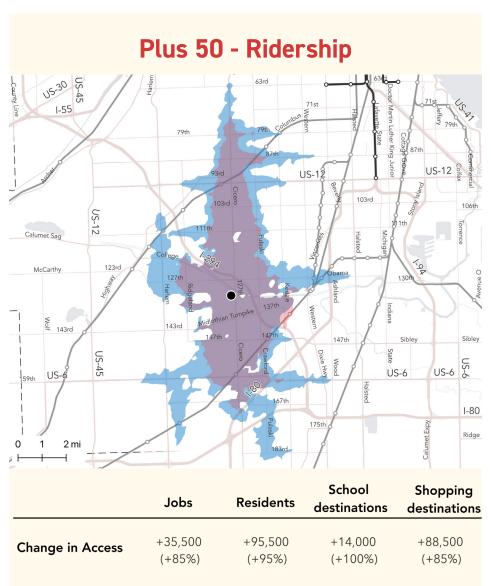
67 - Rivercrest Shopping Center

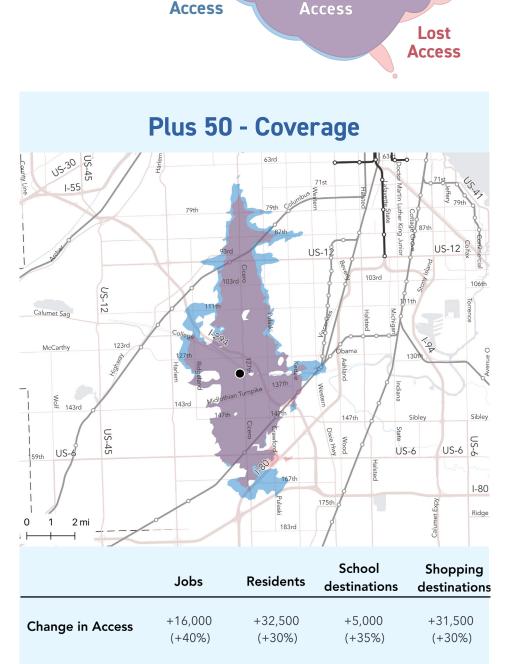
On a weekday in the daytime, how far could I go in 60 minutes by transit and walking, depending on the network concept, compared to where I can go now?

Starting location: Cook County

13200 Cicero Ave, Crestwood, IL







New

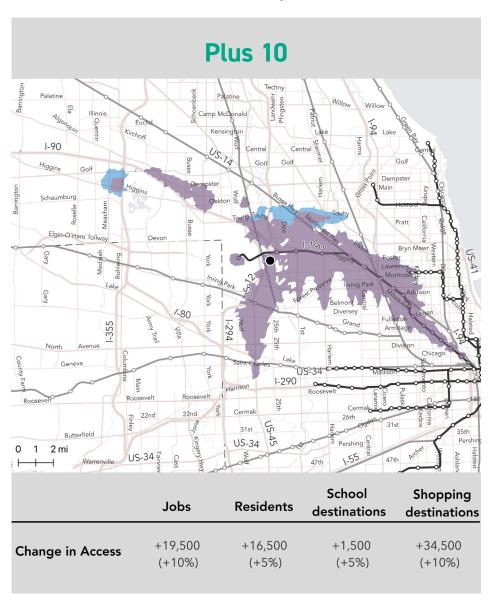
Retained

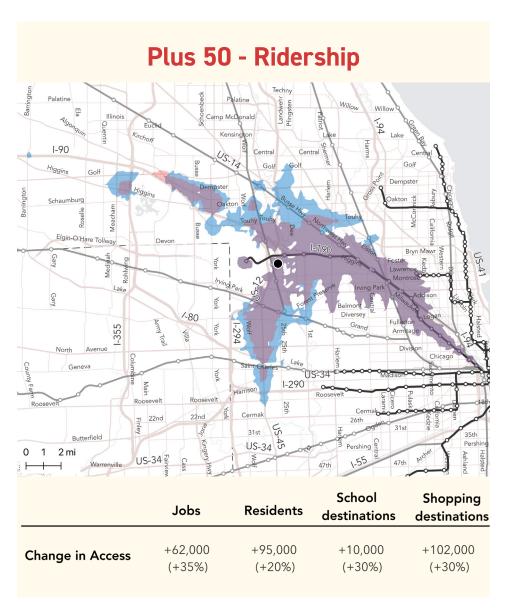
68 - Rosemont - Fashion Outlets

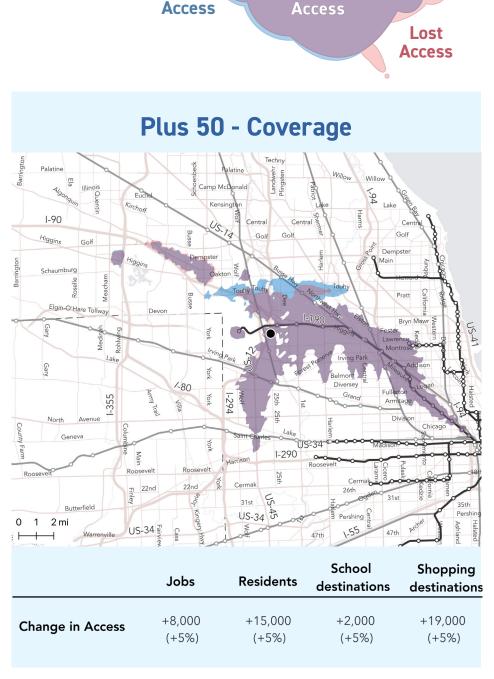
On a weekday in the daytime, how far could I go in 60 minutes by transit and walking, depending on the network concept, compared to where I can go now?

Starting location: Cook County

Balmoral Ave & Fashion Outlets Way, Rosemont, IL







New

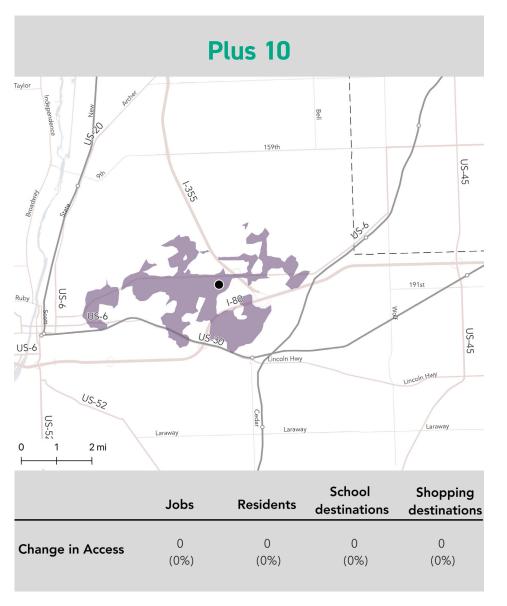
Retained

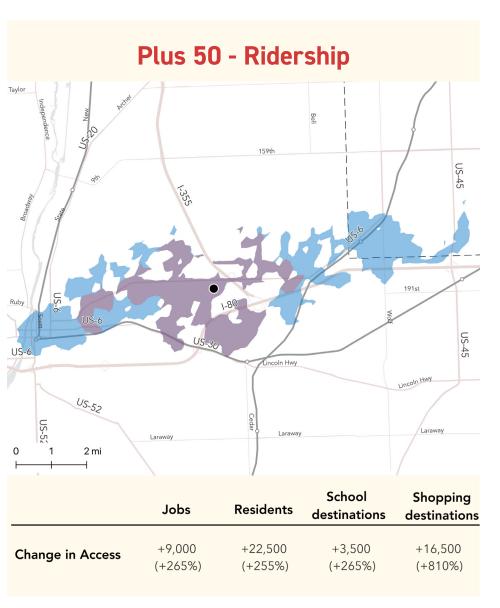
69 - Silver Cross Hospital

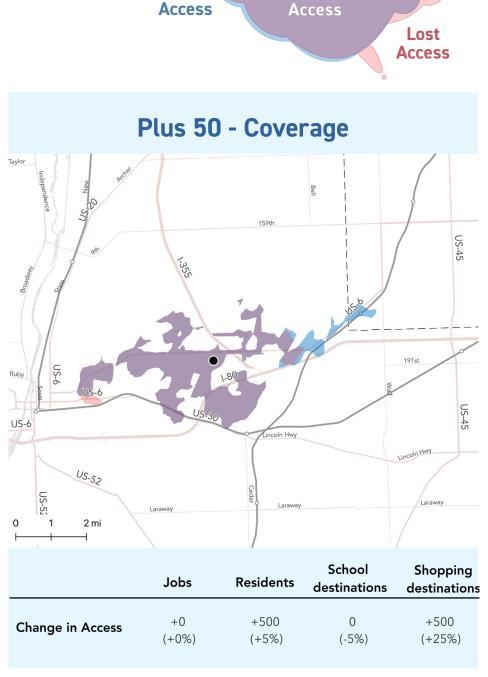
On a weekday in the daytime, how far could I go in 60 minutes by transit and walking, depending on the network concept, compared to where I can go now?

Starting location: Will County

1900 Silver Cross Blvd, New Lennox, IL







New

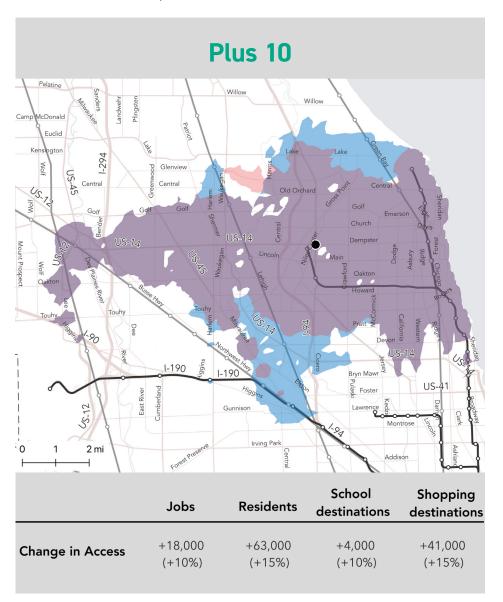
Retained

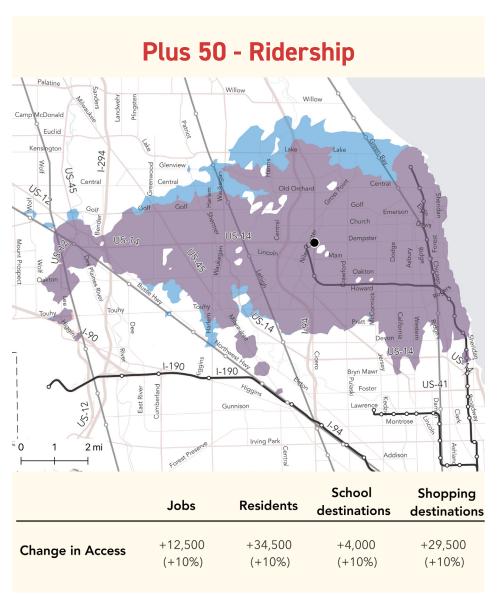
70 - Skokie - Dempster

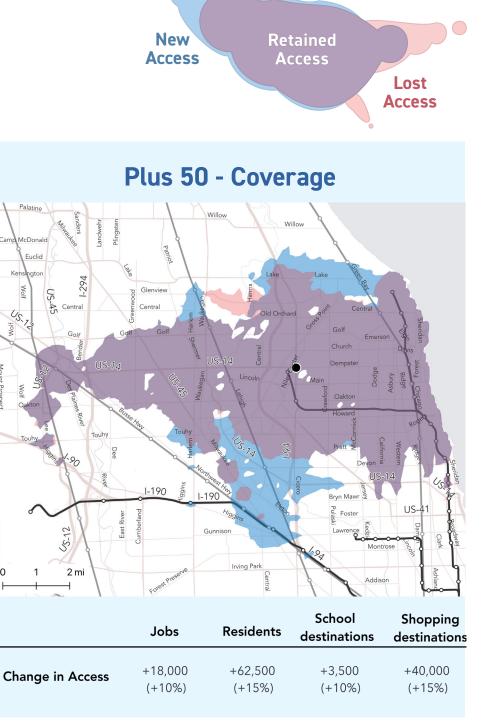
On a weekday in the daytime, how far could I go in 60 minutes by transit and walking, depending on the network concept, compared to where I can go now?

Starting location: Cook County

Skokie Blvd & Dempster St, Skokie, IL





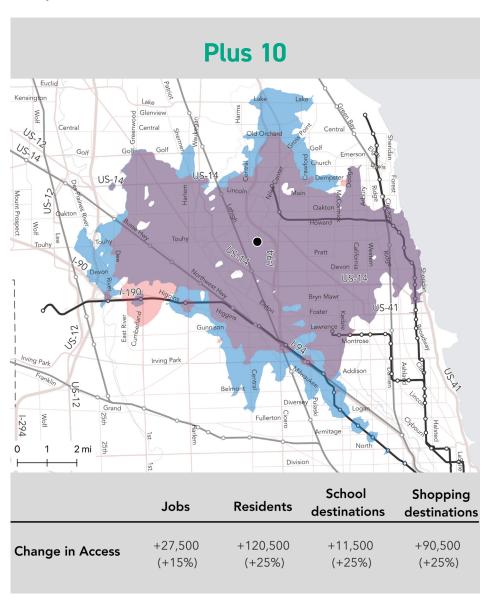


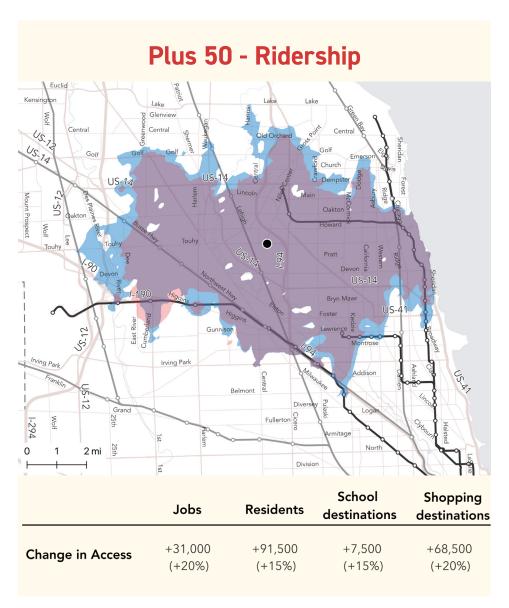
71 - Skokie - Village Crossing

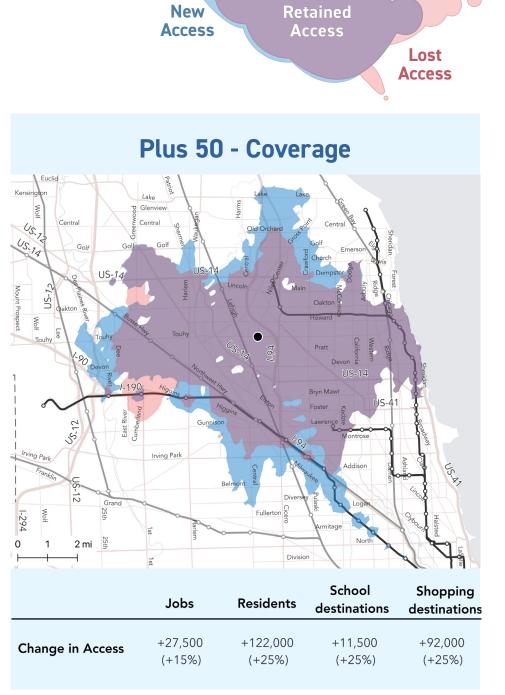
On a weekday in the daytime, how far could I go in 60 minutes by transit and walking, depending on the network concept, compared to where I can go now?

Starting location: Cook County

Touhy Rd & Niles Center Rd, Skokie, IL





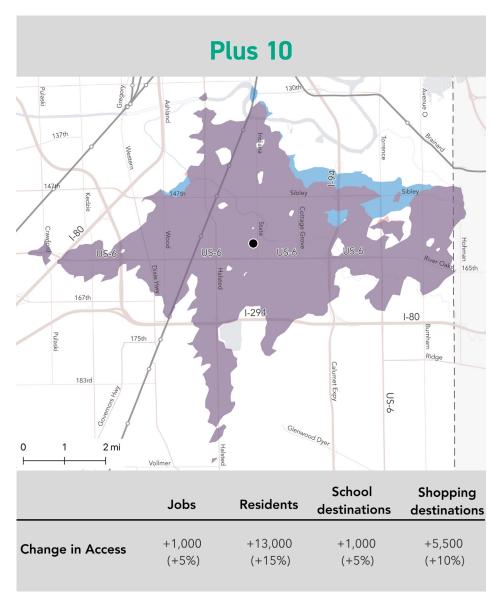


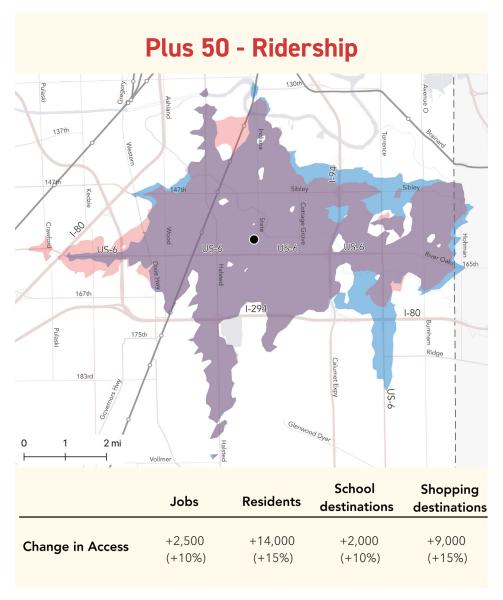
72 - South Suburban College

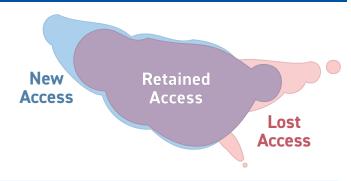
On a weekday in the daytime, how far could I go in 60 minutes by transit and walking, depending on the network concept, compared to where I can go now?

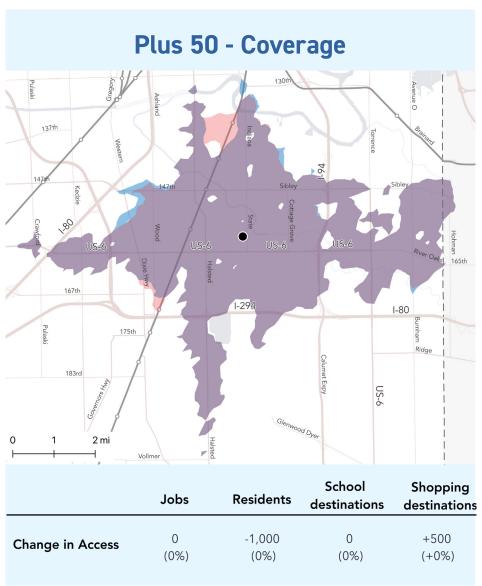
Starting location: Cook County

15800 State St, South Holland, IL







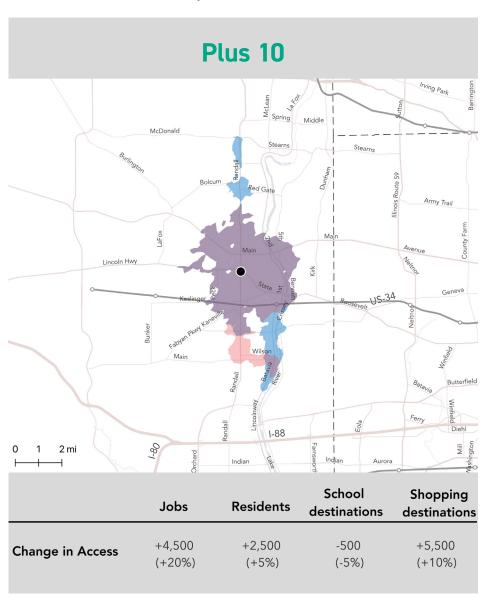


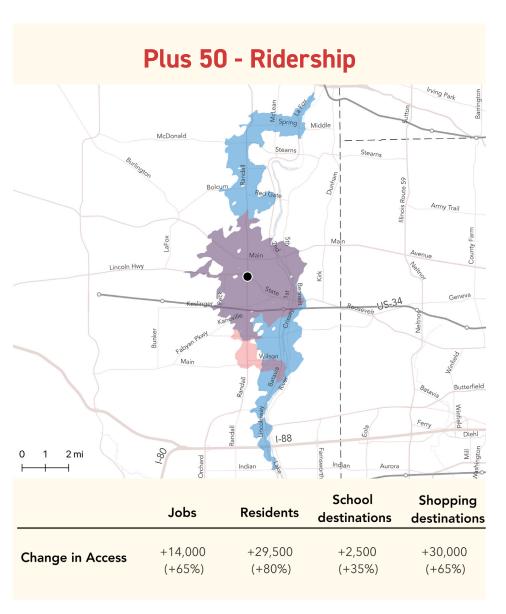
73 - St. Charles - Randall & Lincoln

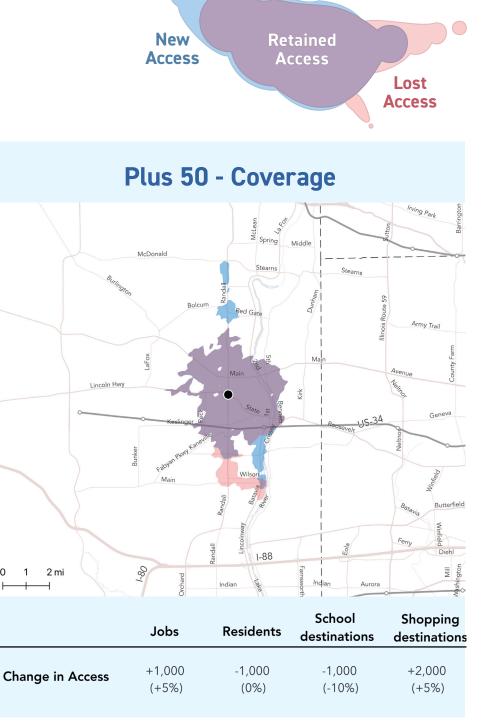
On a weekday in the daytime, how far could I go in 60 minutes by transit and walking, depending on the network concept, compared to where I can go now?

Starting location: Kane County

Randall Rd & Lincoln Hwy, St. Charles, IL





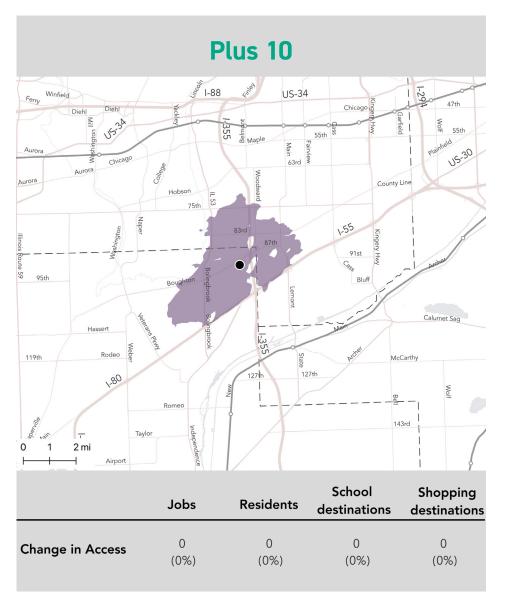


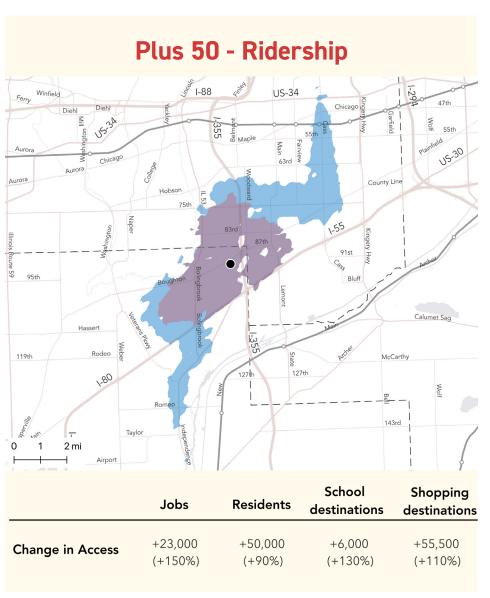
74 - The Promenade Bolingbrook

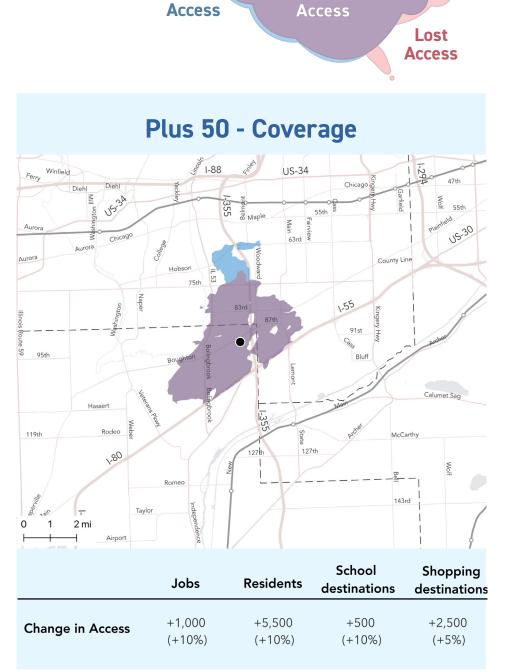
On a weekday in the daytime, how far could I go in 60 minutes by transit and walking, depending on the network concept, compared to where I can go now?

Starting location: Will County

631 E Boughton Rd, Bollingbrook, IL







New

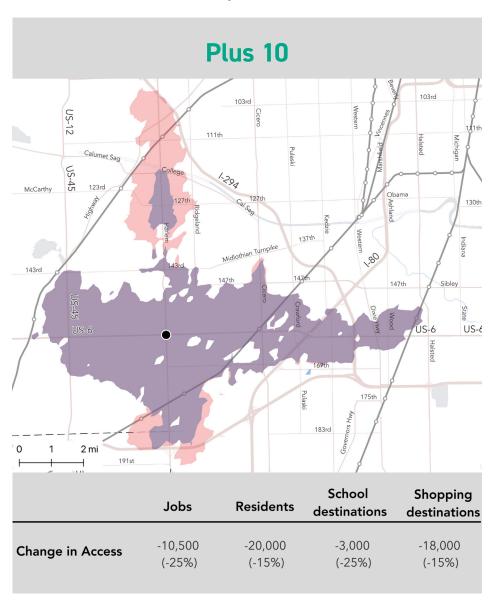
Retained

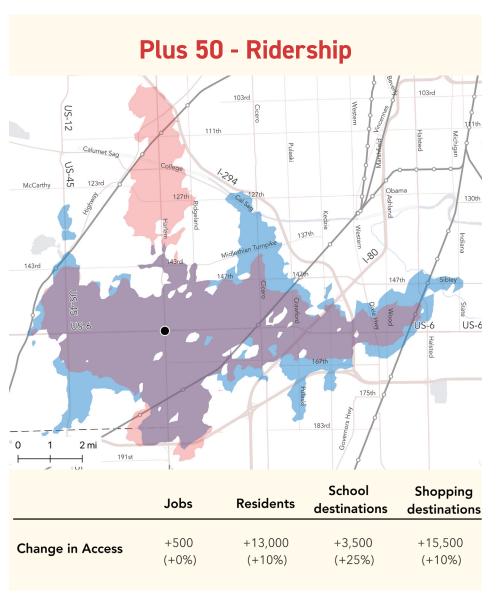
75 - Tinley Park - 159th & Harlem

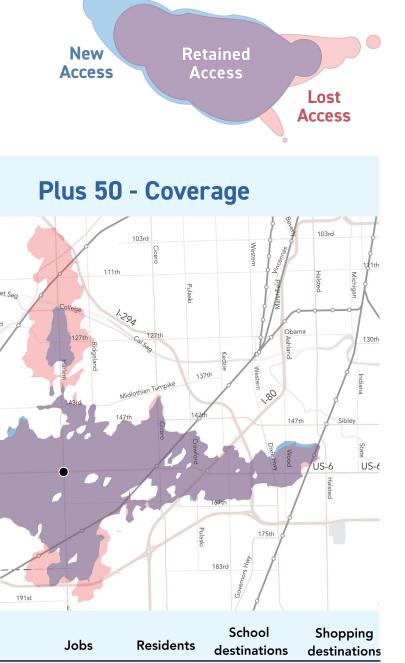
On a weekday in the daytime, how far could I go in 60 minutes by transit and walking, depending on the network concept, compared to where I can go now?

Starting location: Cook County

Harlem Ave & 159th St, Tinley Park, IL





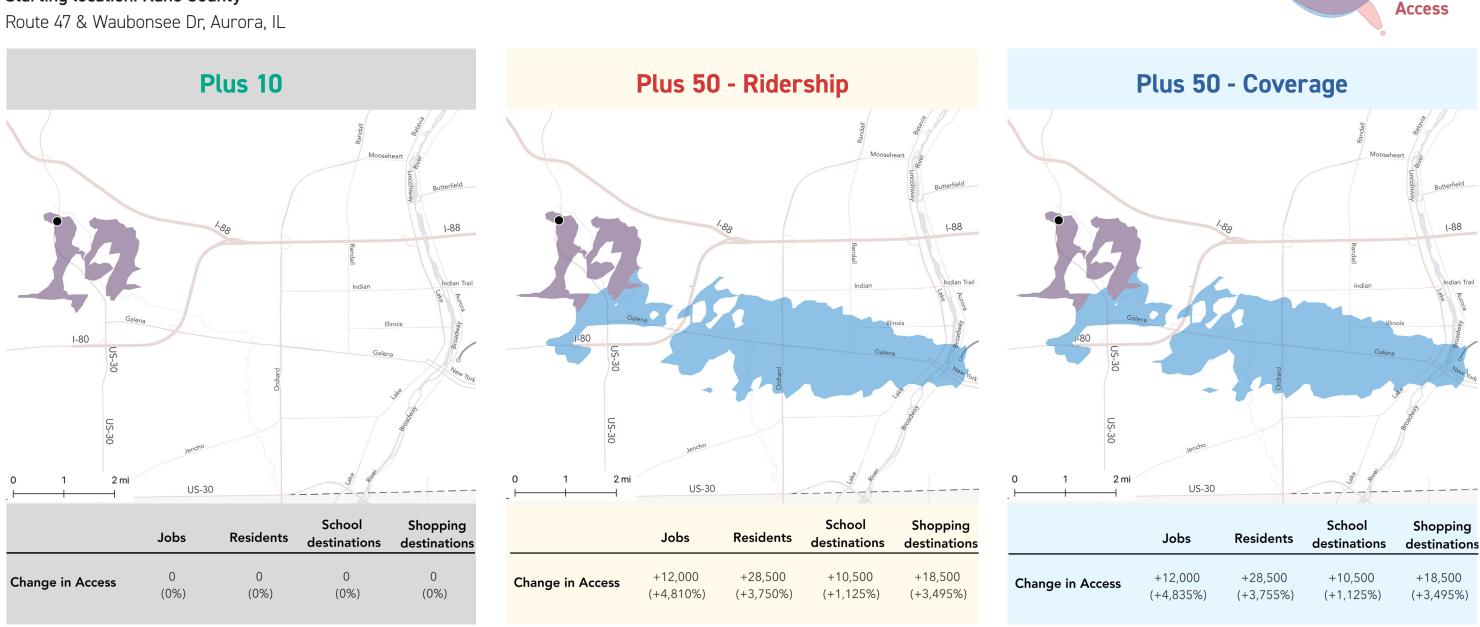


Change in Access	-11,000	-19,500	-3,000	-18,500
	(-25%)	(-15%)	(-25%)	(-15%)

76 - Waubonsee College - Main Campus

On a weekday in the daytime, how far could I go in 60 minutes by transit and walking, depending on the network concept, compared to where I can go now?

Starting location: Kane County



Travel time includes walking, waiting, and time spent on-board, including time spent transferring where applicable. Average waiting time at a stop is half the scheduled time between two buses or trains.

New

Access

Retained

Access

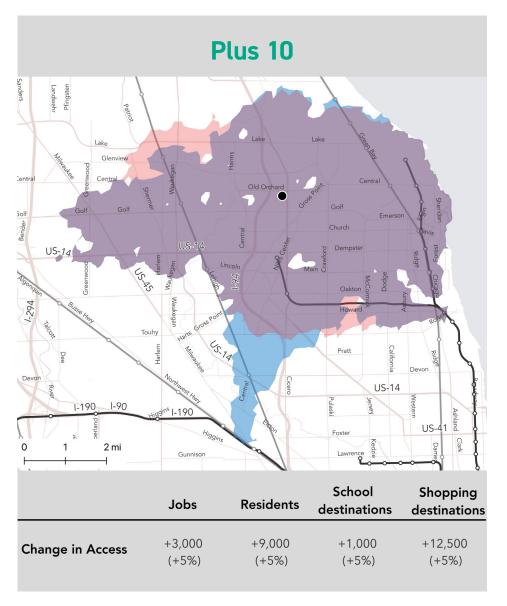
Lost

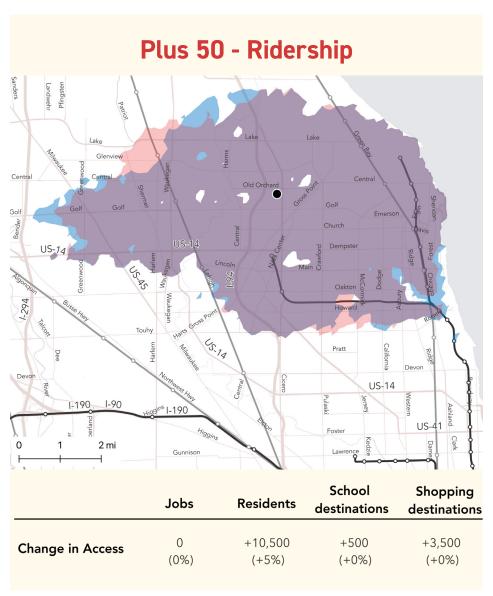
77 - Westfield Old Orchard

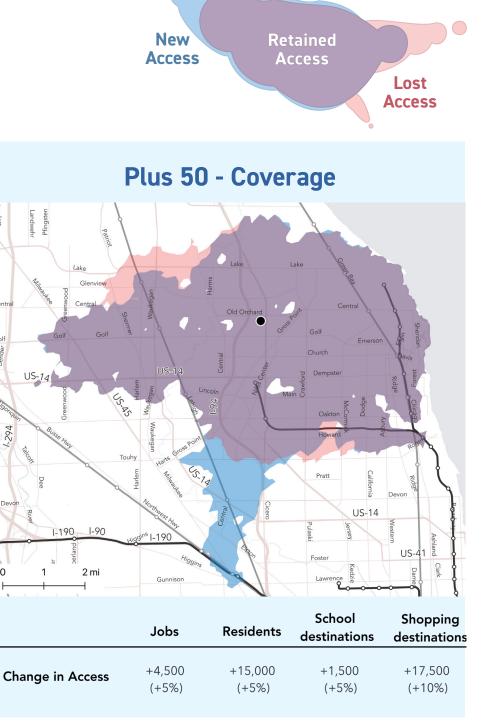
On a weekday in the daytime, how far could I go in 60 minutes by transit and walking, depending on the network concept, compared to where I can go now?

Starting location: Cook County

4905 Old Orchard Center, Skokie, IL





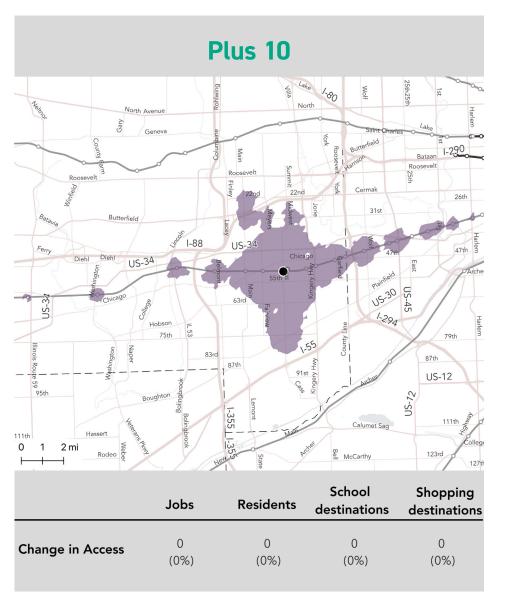


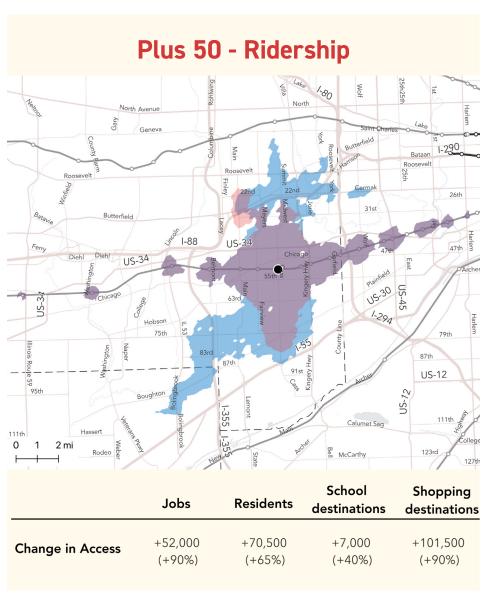
78 - Westmont Metra

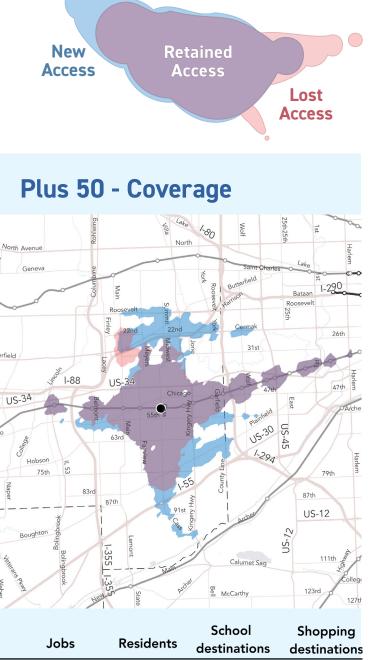
On a weekday in the daytime, how far could I go in 60 minutes by transit and walking, depending on the network concept, compared to where I can go now?

Starting location: DuPage County

Cass Ave & W Quincy St, Westmont, IL







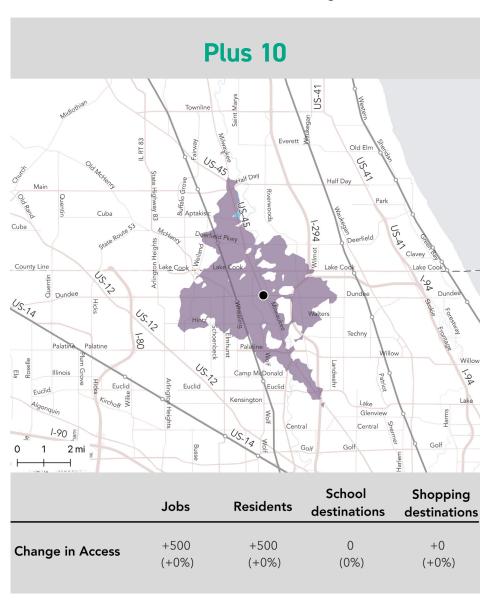
	Jobs	Residents	destinations	destination
Change in Access	+36,500 (+60%)	+28,500 (+25%)	+4,500 (+25%)	+49,500 (+45%)

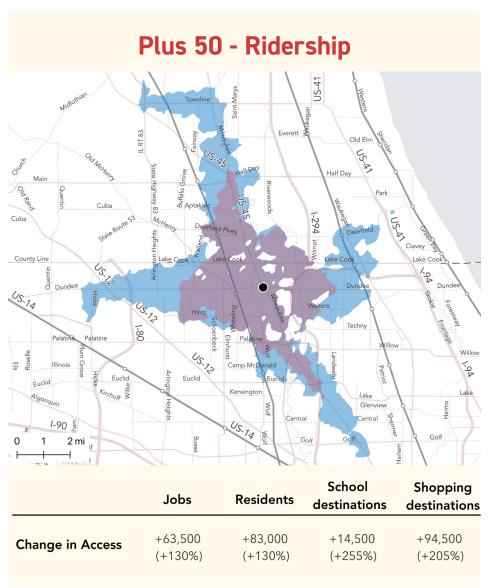
79 - Wheeling - Milwaukee & Dundee

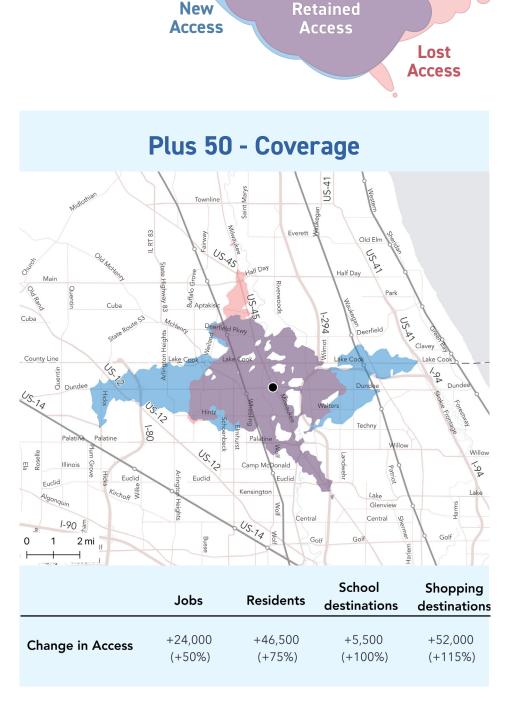
On a weekday in the daytime, how far could I go in 60 minutes by transit and walking, depending on the network concept, compared to where I can go now?

Starting location: Cook County

N Milwaukee Ave & E Dundee Rd, Wheeling, IL





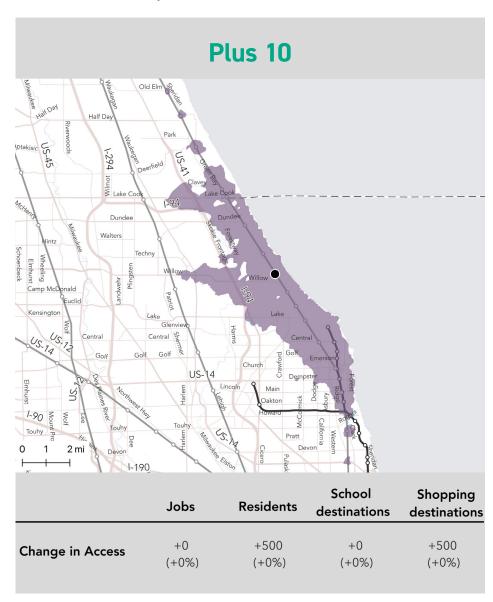


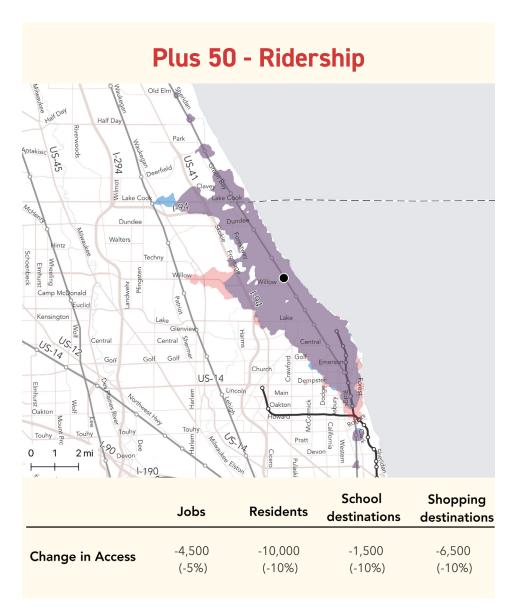
80 - Winnetka - Downtown

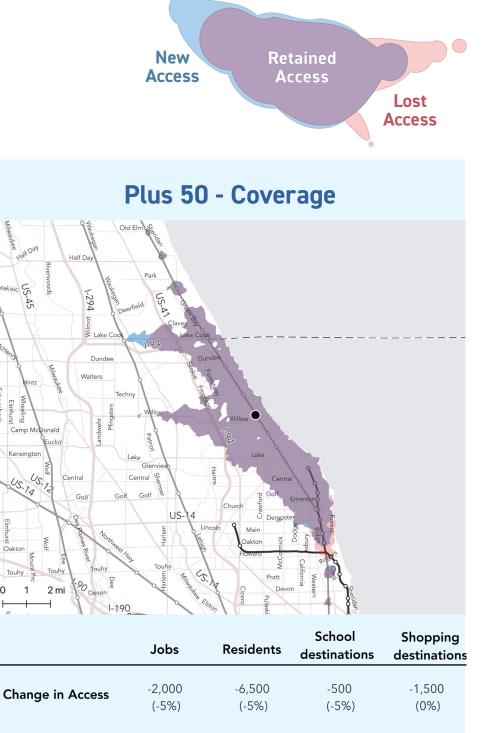
On a weekday in the daytime, how far could I go in 60 minutes by transit and walking, depending on the network concept, compared to where I can go now?

Starting location: Cook County

Elm St & Green Bay Rd, Winnetka, IL





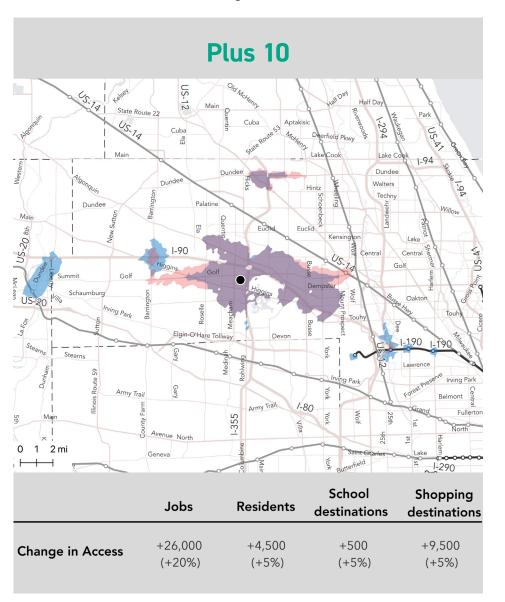


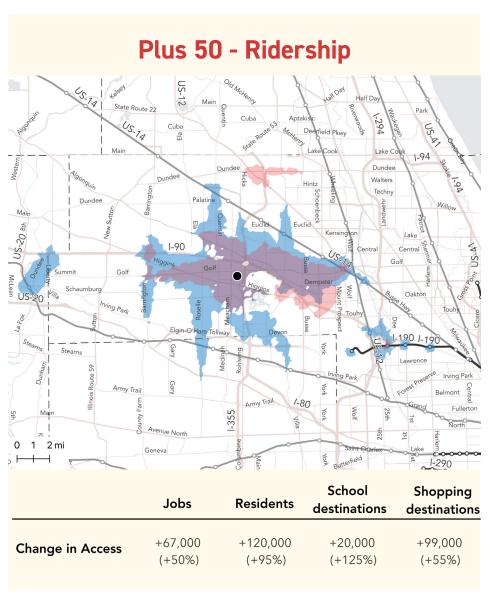
81 - Woodfield Mall

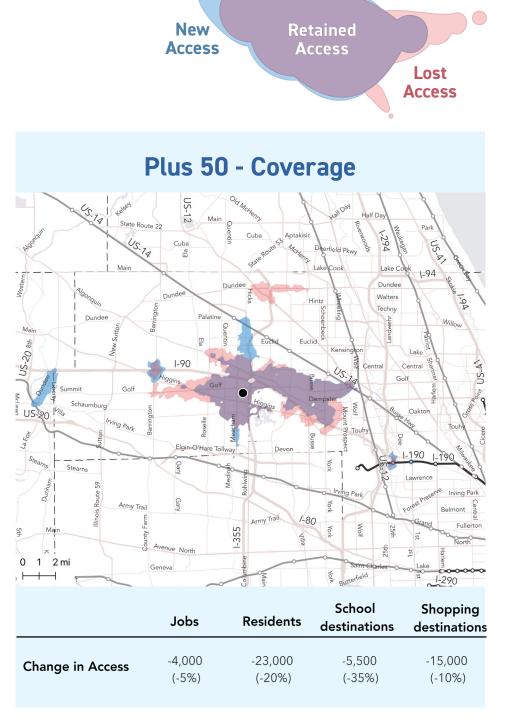
On a weekday in the daytime, how far could I go in 60 minutes by transit and walking, depending on the network concept, compared to where I can go now?

Starting location: Cook County

5 Woodfield Mall, Schaumburg, IL



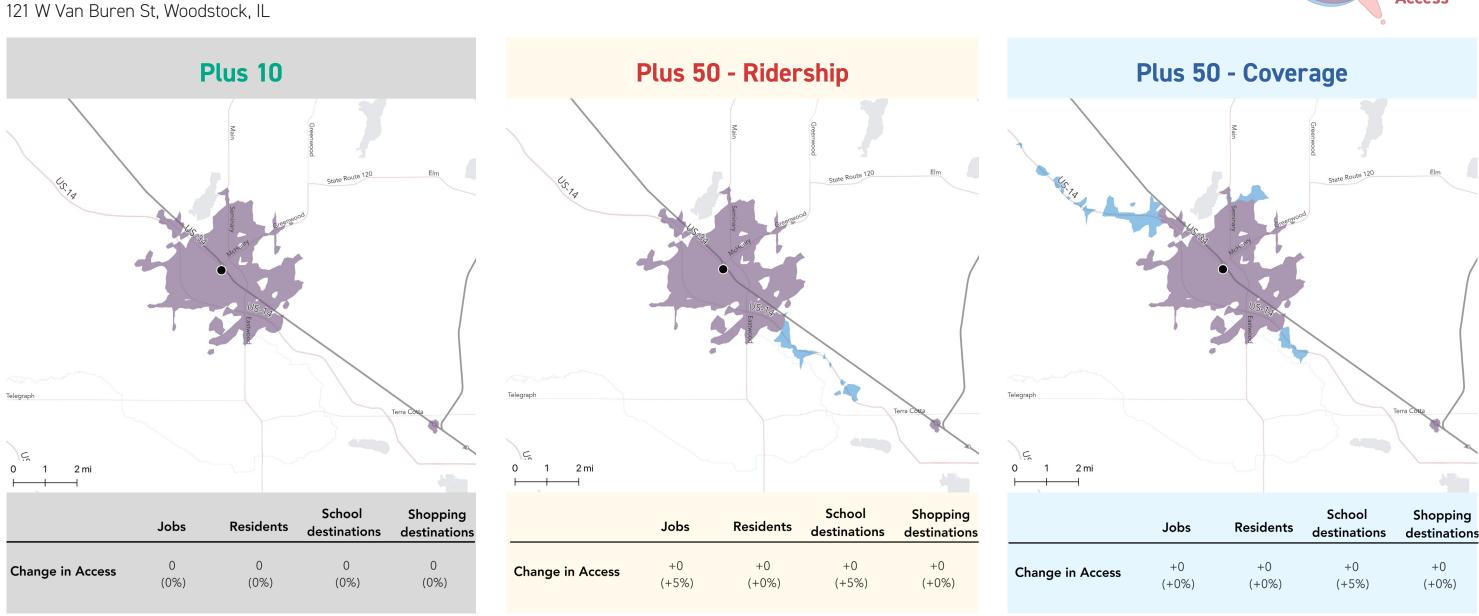




82 - Woodstock Square

On a weekday in the daytime, how far could I go in 60 minutes by transit and walking, depending on the network concept, compared to where I can go now?

Starting location: McHenry County



Access Access Lost **Access** destinations

New

Retained

83 - Yorktown Center

On a weekday in the daytime, how far could I go in 60 minutes by transit and walking, depending on the network concept, compared to where I can go now?

Starting location: DuPage County

203 Yorktown Shopping Center, Lombard, IL

